FY 2023-2026 Transportation Improvement Program

Mississippi Gulf Coast Metropolitan Planning Organization

Draft

Mississippi Gulf Coast Metropolitan Planning Organization Transportation Improvement Program

FY 2023- 2026

NON-DISCRIMINATION NOTIFICATION:

GRPC prohibits discrimination in all of its programs, services and activities. Public participation is solicited without regard to race, color, national origin, age, sex, religion, disability, or other protected status.

NOTATION OF FINANCIAL ASSISTANCE:

The preparation of this document has been financed in part through grants from the United States Department of Transportation, Federal Highway Administration, the Federal Transit Administration, and the Mississippi Department of Transportation. It was prepared as tasked in the Mississippi Gulf Coast MPO's FY 21-22 Unified Planning Work Program Task A-2.

TRANSIT PROGRAM OF PROJECTS:

Also listed in this document is Coast Transit Authority's Program of Projects that are funded by the Federal Transit Administration. The public meetings/comment period will satisfy the public participation requirements for the FTA Section 5307 and 5309 POP notice.

THE GULF COAST MPO

The Metropolitan Planning Organization (MPO) is a federally mandated planning body responsible for coordinating transportation programs in US Census designated urbanized areas. The Gulf Regional Planning Commission (GRPC) serves as the MPO for the Mississippi Gulf Coast and is the lead agency responsible for developing and administering plans and activities required to maintain eligibility and receive federal funds for the transportation systems in Hancock, Harrison and Jackson counties. The primary mission of the MPO is to develop and maintain a transportation planning process that is compliant with federal and state requirements and supports the development and enhancement of sustainable multimodal facilities, programs and systems in the Mississippi Gulf Coast area. The Transportation Improvement Program (TIP) is one of the most important products of the MPO's planning process.

THE TIP

The Transportation Improvement Program (TIP) is a financially constrained program developed through an on-going planning process for addressing short-term transportation priorities that are consistent with the MS Gulf Coast's Metropolitan Transportation Plan (MTP), the long-range transportation plan for our region. The TIP is developed and approved by the MPO and is included, without modification, in the Statewide Transportation Improvement Program (STIP) following approval by the Governor. The TIP can be amended by approval of the MPO policy committee. The Gulf Coast MPO allocates Surface Transportation Block Grant (STBG) and Transportation Alternative (TA) funds through TIP policies and processes described in the MPO Handbook and Prospectus.

The Gulf Coast TIP identifies timing and funding of all federally funded transportation projects scheduled for implementation in the three coastal counties over a four-year period. The TIP identifies funding amounts, source of funds, project sponsor, type of project and year of funding for each project. All projects in the TIP must be consistent with goals and projects identified in the area's Metropolitan Transportation Plan. The TIP development process allows for public involvement at various points including public meetings where proposed projects are presented and discussed. Specific polices for public review are included in the MPO's *Public Participation Plan*.

The TIP development process occurs every two years, however the MPO provides opportunities to revise the projects in the TIP. Two types of changes include "amendment" and "administrative modification" depending on the level of change being made to the project. An amendment is a revision being made to the scope, termini, removal of a project or addition of a project. A modification is considered a minor revision to the TIP or STIP including the MS Gulf Coast MPO 20% maximum cost increase to a project. Specific polices for TIP changes are included in the MPO Handbook and Prospectus.

GULF COAST PLANNING AREA

The Mississippi Gulf Coast Planning Area encompasses three counties in which are located 12 municipalities: Waveland, Bay St. Louis and Diamondhead in Hancock County; Pass Christian, Long Beach, Gulfport, Biloxi and D'Iberville in Harrison County; and Ocean Springs, Gautier, Pascagoula and Moss Point in Jackson County. There are two distinct urbanized areas within the planning area: the Gulfport Urbanized Area (UZA) which stretches from Bay Saint Louis to Ocean Springs and includes portions of all three coastal counties; and the Pascagoula UZA located in the eastern half of Jackson County.

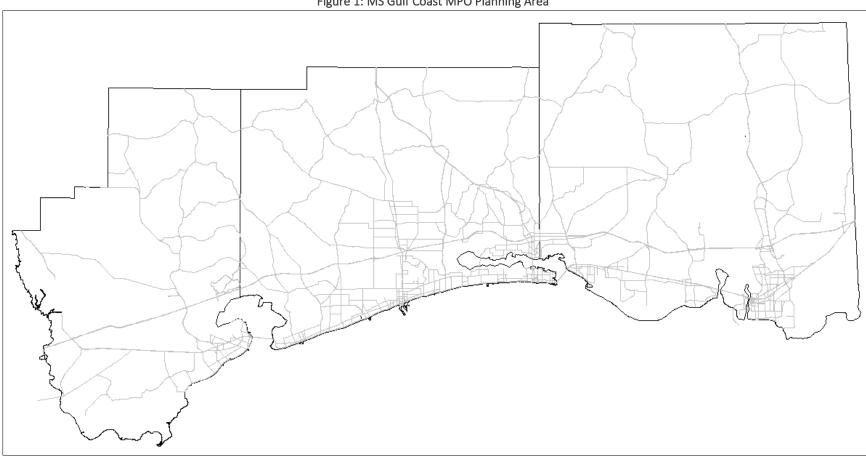


Figure 1: MS Gulf Coast MPO Planning Area

NATIONAL GOAL AND EMPHSIS AREAS

The TIP development process reflects the priorities and direction of the region guided by MPO Planning Factors. The MPO considers projects that will address the planning factors presented in Table 1 below.

Table 1: Planning Factors

- Economic Vitality Support the economic vitality of the metropolitan area, especially by enabling global competitiveness, productivity, and efficiency
- Safety Increase the safety of the transportation system for motorized and non-motorized users
- Security Increase the security of the transportation system for motorized and non-motorized users
- Mobility & Accessibility Increase the accessibility and mobility of people and for freight
- Environment Protect and enhance the environment, promote energy conservation, improve the quality of life, and promote consistency between transportation improvements and State and local planned growth and economic development patterns
- Multimodal Connectivity Enhance the integration and connectivity of the transportation system, across and between modes, for people and freight
- Operations Promote efficient system management and operation
- Preservation Emphasize the preservation of the existing transportation system
- Reliability & Resiliency Improving transportation system resiliency and reliability
- Storm water Reducing (or mitigating) the stormwater impacts of surface transportation
- Tourism Enhancing travel and tourism

TIP INVESTMENT STRATEGY

The Gulf Coast TIP process places emphasis on the development of specific project types through project categories referred to as "groups". The TIP groups influence how federal transportation funds are spent through earmarking a portion of these funds to support specific areas. Funding groups encourage the use of STBG funds for smaller, quicker-implementation projects, encourage investment in priority focus areas, control amount of funding in an area and expedite project delivery and being more responsive to needs by not requiring a TIP amendment for each project.

TIP PROJECT EVALUATION AND PRIORITIZATION

Given the fiscal realities of today and tomorrow with demands for budget reductions at all levels of national, state, and local government, decisions on where and how to spend the Mississippi Gulf Coast MPO's allocation of STBG transportation funds should not be taken lightly. To ensure that the most beneficial projects are implemented, a project prioritization process is used. The criteria

used are based on federal goals, emphasis areas and performance measures for the MPO. Projects are evaluated by MPO staff and prioritized as needed to achieve performance targets and link investment decisions to goals.

PERFORMANCE MANAGEMENT

In 2012, the transportation MAP-21 was developed with the intent of creating a streamlined, performance-based, multimodal program. MAP-21 increased the accountability and transparency of Federal highway programs by improving transportation investment decision-making through performance-based planning and programming. Performance measurement provides the MPO with a better ability to identify and mitigate issues with their respective transportation networks. The Infrastructure Investment and Jobs Act (IIJA) continues MAP-21's overall performance approach and ensures that State DOT's and MPO's invest in projects that collectively make progress toward the National Goals that were established by Congress.

Table 2: Performance Goals

- Safety To achieve a significant reduction in traffic fatalities and serious injuries on all public roads
- Infrastructure condition To maintain the highway infrastructure asset system in a state of good repair
- Congestion reduction To achieve a significant reduction in congestion on the National Highway System
- System reliability To improve the efficiency of the surface transportation system
- Freight movement and economic vitality To improve the national freight network, strengthen the ability of rural communities to access national and international trade markets, and support regional economic development
- Environmental sustainability To enhance the transportation system while protecting and enhancing the natural environment
- Reduced project delivery delays To reduce project costs, promote jobs and the economy, and expedite the movement of people and goods by accelerating project completion through eliminating delays in the project development and delivery process, including reducing regulatory burdens and improving agencies' work practices

The MPO, MDOT and CTA cooperatively develop and sharing information related to transportation performance data, the selection of performance targets, the reporting of performance to be used in tracking progress toward attainment of critical outcomes for the region of the MPO. The MPO will support CTA's State of Good Repair targets by programming capital improvement transit projects in the MTP and TIP. The MPO collaborates with MDOT on Safety, pavement and bridge, system performance and freight performance by reviewing STIP and TIP project to assess their impacts and identifying projects from MPO planning to support the measures. This TIP was developed in consideration of the established performance measures and targets. As required under current the most recent transportation act, the Gulf Coast MPO will establish performance targets, and track progress towards target achievement, for the following performance measures except as noted:

Table 3: Performance Measures

Safety (PM1)

- Number of fatalities
- Rate of fatalities per 100 million Vehicle Miles Traveled (VMT)
- Number of serious injuries
- Rate of serious injuries per 100 million Vehicle Miles Traveled (VMT)
- Number of non-motorized fatalities and serious injuries

Pavement Condition (PM2)

- Percent of pavements on the Interstate System in Good condition.
- Percent of pavements on the Interstate System in Poor condition.
- Percent of the non-interstate National Highway System in Good condition.
- Percent of the non-interstate National Highway System in Poor condition.

Bridge Condition (PM2)

- Percent of National Highway System bridges in Good condition.
- Percent of National Highway System bridges in Poor condition.

System Performance (PM3)

- Percent of the Person-Miles Traveled on the Interstate that are reliable.
- Percent of the Person Miles Traveled on the Non-Interstate National Highway System that are reliable.
- Truck Travel Time Reliability (TTTR) index on the Interstate

Traffic Congestion

- Annual hours of peak hour excessive delay per capita. *
- Percentage of Non-Single Occupancy Vehicle Travel. *

Total Emissions Reduction

 Total emissions reductions by applicable pollutants under the CMAQ program. *

Transit State of Good Repair

- Percentage of revenue vehicles exceeding their Useful Life Benchmark (ULB)
- Percentage of non-revenue service vehicles exceeding their ULB
- Percentage of facilities rated under 3.0 on the Transit Economic Requirements Model (TERM)
- Number of fatalities by mode
- Rate of fatalities per 100,000 total vehicle revenue miles by mode
- Number of injuries by mode
- Rate of injuries per 100,000 total vehicle revenue miles by mode
- Number of safety events by mode
- Rate of safety events per 100,000 total vehicle revenue miles by mode
- Mean distance between major mechanical failures by mode

^{*}Not required for Gulf Coast MPO

FISCAL CONSTRAINT

Federal regulations require that financial constraint of the Transportation Improvement Program (TIP) be demonstrated and maintained by year and shall include sufficient financial information to determine which projects are to be implemented using current and/or reasonably available revenues. The MPO will use the figures below to develop their fiscal constraint for the STBG and TAP funds for the planning area.

Congress passes a new *Transportation Bill* approximately every four to six years, the latest of which is entitled the *Infrastructure Investment and Jobs Act (IIJA)*. The Transportation Bill authorizes to each state a certain amount for each funding category (STBG, TAP, etc.) for the federal fiscal years it covers. These authorizations are based on the funds expected to be available in the Highway Trust Fund. Congress then passes an *Appropriation Bill* near the beginning of each year that establishes the exact amounts that the states can actually spend in their highway program. The appropriation bill establishes a certain percentage of the total authorization for the states, which is referred to as an *Obligation Limitation*. MDOT suballocates STBG funds to its urbanized areas with over 200,000 in population (Gulfport, UZA) and must make obligation limitation available based on the criteria set forth in 23 U.S.C. 133(e). MDOT makes available 100% of the Gulfport UZA suballocation obligation limitation for each fiscal year to actually spend.

TRANSIT PROGRAM OF PROJECTS

The Program of Projects (POP) reflects the Gulf Coast's federally supported transit projects over the next four fiscal years. The POP is consistent with the Metropolitan Transportation Plan (MTP) which implements regionally significant transit projects. The TIP lists each of FTA programs, the program funding sub-allocations, the government funding participation all which is identified by an ARC identification number. Notice for review of the POP is conducted by the MPO simultaneously with amendments and updates to the TIP. Public notice given is as follows: "Also listed in this document is Coast Transit Authority's Program of Projects that are funded by the Federal Transit Administration. The public meetings/comment period will satisfy the public participation requirements for the FTA Section 5307 and 5309 POP notice. The proposed CTA Program of Projects will be final unless revised as a result of public comment."

Satisfying the Requirement for Public Participation in Development of the POP using the Transportation Improvement Program Process. Federal transit law and joint FHWA/FTA planning regulations governing the metropolitan planning process require a locality to include the public and solicit comment when the locality develops its metropolitan long[1]range (twenty-year) transportation plan and its (four-year) metropolitan TIP. Accordingly, FTA has determined that when a recipient follows the procedures of the public involvement process outlined in the FHWA/FTA planning regulations, the recipient satisfies the public participation requirements associated with development of the POP that recipients of Section 5307 funds must meet. See 23 CFR part 450 and 49 CFR part 613 (specifically Subpart B, "Statewide Transportation Planning," and Subpart C, "Metropolitan Transportation Planning and Programming").

A recipient that chooses to integrate the two should coordinate with the MPO and make sure the public knows that the recipient is using the public participation process associated with TIP development to satisfy the public hearing requirements of Section 5307(b). The recipient must ensure the TIP document explicitly states that public notice of public involvement activities and time established for public review and comment on the TIP will satisfy the POP requirements of the Section 5307 Program. Furthermore, if recipients intend to follow such an ongoing practice, FTA encourages them to include such a reference in the metropolitan planning agreement required between public transportation operators, MPOs, and states, as called for in 23 CFR 450.314. Regulations at 23 CFR 450.316 provide a detailed description of the public participation plan.

PUBLIC REVIEW

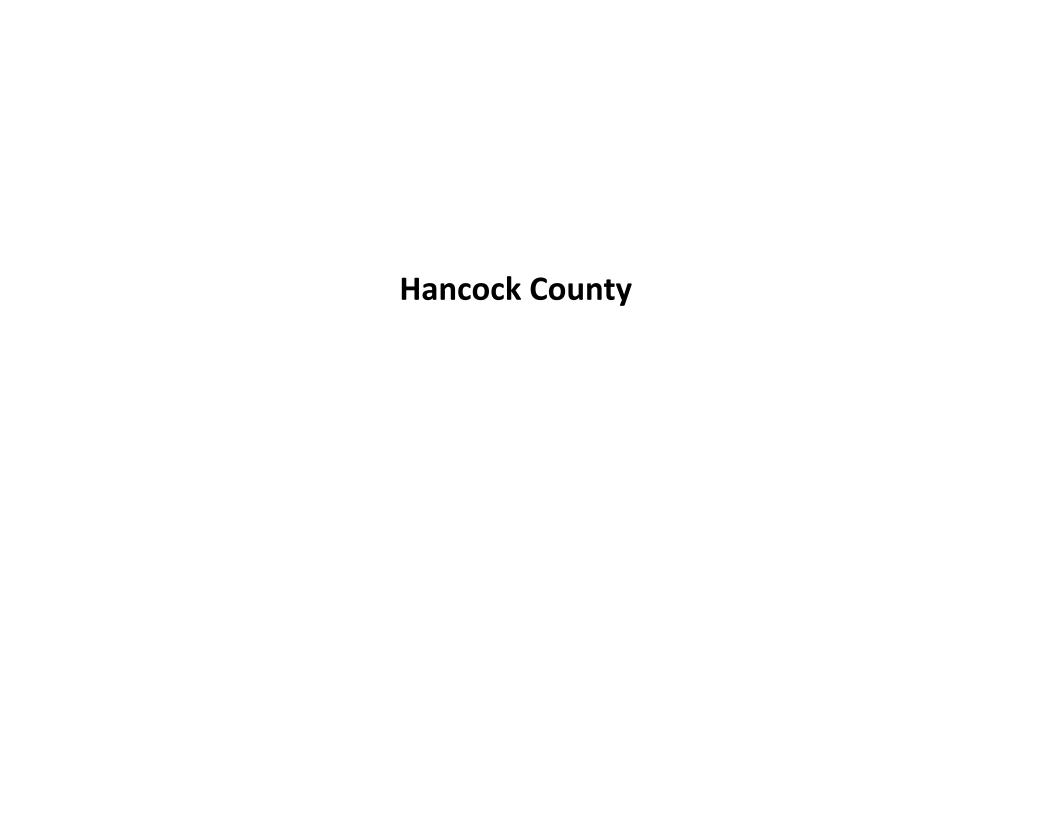
June 16, 2022 to August 2, 2022

Mississippi Gulf Coast TIP: Estimated Funding for FY2021-2024

a)	Funding Source	Carryover	Federal	Local	Total
nat	TMA	\$16,406,645	\$5,324,252	\$1,331,063	\$6,655,315
stimate	Non Urban	\$816,543	\$778,331	\$194,583	\$972,914
ES	Transportation Alternatives	\$1,126,134	\$701,459	\$175,365	\$876,824
023	Safety Group	\$500,000	\$500,000	\$125,000	\$625,000
Y2028	Studies/Projects Group	\$261,033	\$250,000	\$62,500	\$312,500
-	Highway Infrastucture Program	\$2,292,779	\$0	\$0	\$0
a	Funding Source	Carryover	Federal	Local	Total
Estimate	TMA		\$5,445,737	\$1,361,434	\$6,807,171
tin	Non Urban		\$778,331	\$194,583	\$972,914
	Transportation Alternatives		\$715,488	\$178,872	\$894,360
024	Safety Group		\$500,000	\$125,000	\$625,000
Y2024	Studies/Projects Group		\$250,000	\$62,500	\$312,500
Н	Highway Infrastucture Program		\$0	\$0	\$0
a	Funding Source	Carryover			
Estimate	TMA		\$5,569,652	\$1,392,413	\$6,962,065
itin	Non Urban		\$778,331	\$194,583	\$972,914
ES	Transportation Alternatives		\$729,798	\$182,450	\$912,248
Y2025	Safety Group		\$500,000	\$125,000	\$625,000
.72	Studies/Projects Group		\$250,000	\$62,500	\$312,500
	Highway Infrastucture Program		\$0	\$0	\$0
a	Funding Source	Carryover			
stimate	TMA		\$5,696,045	\$1,424,011	\$7,120,056
tin	Non Urban		\$778,331	\$194,583	\$972,914
6 Es	Transportation Alternatives		\$744,394	\$186,099	\$930,493
026	Safety Group		\$500,000	\$125,000	\$625,000
FY202	Studies/Projects Group		\$250,000	\$62,500	\$312,500
	Highway Infrastucture Program		\$0	\$0	\$0

NOTE: Funding estimates are based on the reasonable expectation of continued funding for all federally supported programs.

PROJECTS FOR F Jurisdiction	Project	Termini	Туре	Federal Share	TMA	Non-Urban	TAP	Safety	Studies	HIPF
		Termini	Study	\$80,000	TIVIA	Non-orban	-71	Saicty	\$80,000	, iii-i
ulfport	Pavement Management								\$60,000	
Bay St Louis	Washington Street Sidewalks	Old Spanish Trail to St Francis Street	Bike/Ped	\$120,000	\$120,000					
Ocean Springs	East Beach Dr. Pathway	Holcomb Boulevard to Halstead Road	Bike/Ped	\$384,000	\$384,000					
Ocean Springs	US 90 Intersection Study	Washington Ave and MLK	Study	\$120,000					\$120,000	
Ocean Springs	Hanshaw Road	Cabildo Place	Bike/Ped	\$82,680			\$82,680			
Harrison County	Bethel/Success Road	US 49 to Success Road and Bethel Road to Hwy 67	Preservation	\$471,200	\$471,200					
Jackson County	Lemoyne Boulevard	McCann Road to 3300 feet east	Bike/Ped	\$262,151	\$262,151					
D'Iberville*	Popps Ferry Road	Belle St. to Galleria Parkway	Capacity	\$500,000	\$500,000					
Gulfport	Old Hwy 49 Sidewalk	Robinson Road to Dedeaux Road	Bike/Ped	\$160,000			\$160,000			
Biloxi	Pass Road	Rodenberg Avenue	Intersection	\$504,560						\$504
Biloxi	Popps Ferry Raod extension (Phase I)	Pass Road to Coliseum	Capacity	\$4,263,000	\$4,263,000					420 .
Bay St Louis	Ranch Street	Esplanade Street to Athletic Drive	Bike/Ped	\$120,000	54,203,000		\$120,000			
Bay St Louis	Pine Street	Bay High School	Bike/Ped	\$140,000		****	\$140,000			
Moss Point	Macphelah Road	Jefferson Avenue	Intersection	\$921,000		\$921,000				
TOTAL				\$11,522,440	\$6,000,351	\$921,000	\$502,680	\$0	\$200,000	\$504,56
PROJECTS FOR F	Y 2024									
Jurisdiction	Project	Termini	Туре	Federal Share	TMA	Non-Urban	TAP	Safety	Studies	HIPF
Gulfport	Dedeaux Road	Hwy 605 to Jessica Lane	Capacity	\$3,760,000	\$3,760,000					
D'Iberville*	Popps Ferry Road	Belle St. to Galleria Parkway	Capacity	\$2,438,780	\$2,438,780					
Diamondhead	East Aloha Drive PH 2	Veterans to Kalani Drive and Kalani Drive	Bike/Ped	\$489.866	, 3,. 55		\$489.866			
TOTAL				\$9,453,627	\$6,198,780	so	\$489,866	\$0	\$0	\$0
TOTAL				QJ,4JJ,UZ1	90,130,780	QU.	Q-103,000	Ç.	90	γU
PROJECTS FOR F										
Jurisdiction	Project	Termini	Туре	Federal Share	TMA	Non-Urban	TAP	Safety	Studies	HIPF
Diberville	Suzanne Drive	at Automall Parkway	Intersection	\$480,000	\$480,000					
Bay St. Louis	Old Spanish Trail	Seube Street to Main Street	Safety	\$600,000	\$600,000					
Ocean Springs	Ocean Springs Road	US 90 to Rod and Reel and Groveland Road Int	Operations/Int	\$3,850,830	\$3,390,830					\$460
Long Beach	Pineville Road Sidewalks PH II	Harper McCaughan to Klondyke Road	Bike/Ped	\$400,000	\$400,000					-
Diberville	Lamey Bridge Road	Toncrey Road to Diberville Boulevard	Bike/Ped	\$558,400	ψ 100,000		\$558,400			
	Larriey bridge Road	Torrerey Road to Diberville Bodievard	DIKE/ FEU	\$330,400			\$330,400			
	Huer CO2	1.10 to 115.00	Operations	¢400,000						
Bay St. Louis	Hwy 603	I-10 to US 90	Operations	\$400,000	\$400,000					
Bay St. Louis Long Beach	Hwy 603 28th Street	I-10 to US 90 at Klondyke Road	Operations Intersection	\$800,000	\$800,000					
Bay St. Louis						\$0	\$558,400	\$0	\$0	\$460,000
Bay St. Louis Long Beach TOTAL	28th Street			\$800,000	\$800,000	\$0	\$558,400	\$0	\$0	\$460,00
Bay St. Louis Long Beach	28th Street			\$800,000 \$13,742,420	\$800,000 \$6,070,830			\$0		
Bay St. Louis Long Beach TOTAL PROJECTS FOR F	28th Street			\$800,000 \$13,742,420 Federal Share	\$800,000 \$6,070,830			\$0 Safety	\$0 Studies	\$460,00
Bay St. Louis Long Beach TOTAL	28th Street Y 2026	at Klondyke Road	Intersection	\$800,000 \$13,742,420	\$800,000 \$6,070,830					
Bay St. Louis Long Beach TOTAL PROJECTS FOR F Jurisdiction Hancock County	28th Street Y 2026 Project	at Klondyke Road Termini Hwy 603 to Hwy 607	Type Reconstruction	\$800,000 \$13,742,420 Federal Share	\$800,000 \$6,070,830 TMA \$1,840,567					HIPF
Bay St. Louis Long Beach TOTAL PROJECTS FOR F Jurisdiction Hancock County Jackson County	28th Street Y 2026 Project Texas Flat Road Hwy 609 @ Old Fort Bayou Road	at Klondyke Road Termini Hwy 603 to Hwy 607 Old Fort Bayou Road intersection	Type Reconstruction Operations	\$800,000 \$13,742,420 Federal Share \$1,840,567 \$2,243,640	\$800,000 \$6,070,830 TMA \$1,840,567 \$1,493,640					
Bay St. Louis Long Beach TOTAL PROJECTS FOR F Jurisdiction Hancock County Jackson County Diberville	28th Street Y 2026 Project Texas Flat Road Hwy 609 @ Old Fort Bayou Road Brodie Road	at Klondyke Road Termini Hwy 603 to Hwy 607 Old Fort Bayou Road intersection at Automall Parkway	Type Reconstruction Operations Intersection	\$800,000 \$13,742,420 Federal Share \$1,840,567 \$2,243,640 \$432,000	\$800,000 \$6,070,830 TMA \$1,840,567 \$1,493,640 \$432,000					HIPF
Bay St. Louis Long Beach TOTAL PROJECTS FOR F Jurisdiction Hancock County Jackson County Diberville Harrison County	28th Street Y 2026 Project Texas Flat Road Hwy 609 @ Old Fort Bayou Road Brodie Road Landon Road Widening	at Klondyke Road Termini Hwy 603 to Hwy 607 Old Fort Bayou Road intersection	Type Reconstruction Operations Intersection Capacity	\$800,000 \$13,742,420 Federal Share \$1,840,567 \$2,243,640 \$432,000 \$1,360,000	\$800,000 \$6,070,830 TMA \$1,840,567 \$1,493,640 \$432,000 \$1,360,000					HIPF
Bay St. Louis Long Beach TOTAL PROJECTS FOR F Jurisdiction Hancock County Jackson County Diberville Harrison County Diamondhead	28th Street Y 2026 Project Texas Flat Road Hwy 609 @ Old Fort Bayou Road Brodie Road Landon Road Widening West Aloha	at Klondyke Road Termini Hwy 603 to Hwy 607 Old Fort Bayou Road intersection at Automall Parkway Coleman Road to 34th Street	Type Reconstruction Operations intersection Capacity Reconstruction	\$800,000 \$13,742,420 Federal Share \$1,840,567 \$2,243,640 \$482,000 \$1,360,000 \$800,000	\$800,000 \$6,070,830 TMA \$1,840,567 \$1,493,640 \$432,000					#IPF \$750
Bay St. Louis Long Beach TOTAL PROJECTS FOR F Jurisdiction Hancock County Jackson County Diberville Harrison County Diamondhead Billoxi	28th Street Y 2026 Project Texas Flat Road Hwy 609 @ Old Fort Bayou Road Brodie Road Landon Road Widening West Aloha Pass Road	at Klondyke Road Termini Hwy 603 to Hwy 607 Old Fort Bayou Road intersection at Automall Parkway Coleman Road to 34th Street liberville Drive	Type Reconstruction Operations Intersection Capacity Reconstruction Intersection Intersection	\$800,000 \$13,742,420 Federal Share \$1,840,567 \$2,243,640 \$432,000 \$1,360,000 \$800,000 \$430,560	\$800,000 \$6,070,830 TMA \$1,840,567 \$1,493,640 \$432,000 \$1,360,000 \$800,000					#IPF \$750
Bay St. Louis Long Beach TOTAL PROJECTS FOR F Jurisdiction Hancock County Jackson County Diberville Harrison County Diamondhead Billoxi Billoxi	28th Street Y 2026 Project Texas Flat Road Hwy 609 @ Old Fort Bayou Road Brodie Road Landon Road Widening West Aloha Pass Road Pass Road	at Klondyke Road Termini Hwy 603 to Hwy 607 Old Fort Bayou Road intersection at Automail Parkway Coleman Road to 34th Street Iberville Drive McDonnall Drive	Type Reconstruction Operations Intersection Capacity Reconstruction Intersection Intersection Intersection	\$800,000 \$13,742,420 Federal Share \$1,840,567 \$2,243,640 \$482,000 \$1,360,000 \$800,000 \$430,560 \$488,720	\$800,000 \$6,070,830 TMA \$1,840,567 \$1,493,640 \$432,000 \$1,360,000	Non-Urban				#IPF \$750
Bay St. Louis Long Beach TOTAL PROJECTS FOR F Jurisdiction Hancock County Jackson County Diberville Harrison County Diamondhead Billoxi Billoxi Jackson County Jackson County	28th Street Y 2026 Project Texas Flat Road Hwy 609 @ Old Fort Bayou Road Brodie Road Landon Road Widening West Aloha Pass Road Pass Road Hwy 613	at Klondyke Road Termini Hwy 603 to Hwy 607 Old Fort Bayou Road intersection at Automall Parkway Coleman Road to 34th Street liberville Drive McDonnall Drive Hwy 614	Type Reconstruction Operations Intersection Capacity Reconstruction Intersection Intersection Intersection Intersection Intersection Intersection	\$800,000 \$13,742,420 Federal Share \$1,840,567 \$2,243,640 \$432,000 \$1,360,000 \$800,000 \$430,560 \$488,720 \$600,000	\$800,000 \$6,070,830 TMA \$1,840,567 \$1,493,640 \$432,000 \$1,360,000 \$800,000	Non-Urban \$600,000				HIPF
Bay St. Louis Long Beach TOTAL PROJECTS FOR F Jurisdiction Jurisdicti	28th Street Y 2026 Project Texas Flat Road Hwy 609 @ Old Fort Bayou Road Brodie Road Landon Road Widening West Aloha Pass Road Pass Road Pass Road Hwy 613 Gautier Vancleave Road	at Klondyke Road Termini Hwy 603 to Hwy 607 Old Fort Bayou Road intersection at Automail Parkway Coleman Road to 34th Street Iberville Drive McDonnall Drive	Type Reconstruction Operations Intersection Capacity Reconstruction Intersection Intersection Intersection Intersection Bike/Ped	\$800,000 \$13,742,420 Federal Share \$1,840,567 \$2,243,640 \$432,000 \$1,360,000 \$800,000 \$430,560 \$488,720 \$600,000 \$215,160	\$800,000 \$6,070,830 TMA \$1,840,567 \$1,493,640 \$432,000 \$1,360,000 \$800,000	Non-Urban	TAP			#IPF \$750
Bay St. Louis Long Beach TOTAL PROJECTS FOR F Jurisdiction Hancock County Jackson County Diberville Harrison County Diamondhead Billoxi Billoxi Jackson County Gautier	28th Street Y 2026 Project Texas Flat Road Hwy 609 @ Old Fort Bayou Road Brodie Road Landon Road Widening West Aloha Pass Road Pass Road Hwy 613	at Klondyke Road Termini Hwy 603 to Hwy 607 Old Fort Bayou Road intersection at Automall Parkway Coleman Road to 34th Street liberville Drive McDonnall Drive Hwy 614	Type Reconstruction Operations Intersection Capacity Reconstruction Intersection Intersection Intersection Intersection Intersection Intersection	\$800,000 \$13,742,420 Federal Share \$1,840,567 \$2,243,640 \$432,000 \$1,360,000 \$800,000 \$430,560 \$488,720 \$600,000	\$800,000 \$6,070,830 TMA \$1,840,567 \$1,493,640 \$432,000 \$1,360,000 \$800,000	Non-Urban \$600,000				#IPF \$750
Bay St. Louis Long Beach TOTAL PROJECTS FOR F Jurisdiction Hancock County Jackson County Diberville Harrison County Diamondhead Biloxi Biloxi Jackson County Gautier Bay St Louis	28th Street Y 2026 Project Texas Flat Road Hwy 609 @ Old Fort Bayou Road Brodie Road Landon Road Widening West Aloha Pass Road Pass Road Pass Road Hwy 613 Gautier Vancleave Road	at Klondyke Road Termini Hwy 603 to Hwy 607 Old Fort Bayou Road intersection at Automall Parkway Coleman Road to 34th Street Iberville Drive McDonnall Drive Hwy 614 Valleywood to US 90	Type Reconstruction Operations Intersection Capacity Reconstruction Intersection Intersection Intersection Intersection Bike/Ped	\$800,000 \$13,742,420 Federal Share \$1,840,567 \$2,243,640 \$432,000 \$1,360,000 \$800,000 \$430,560 \$488,720 \$600,000 \$215,160	\$800,000 \$6,070,830 TMA \$1,840,567 \$1,493,640 \$432,000 \$1,360,000 \$800,000	Non-Urban \$600,000	TAP			\$750 \$750 \$430
Bay St. Louis Long Beach TOTAL PROJECTS FOR F Jurisdiction Hancock County Jackson County Diberville Harrison County Diamondhead Biloxi Biloxi Jackson County Gautier Bay St Louis	28th Street Y 2026 Project Texas Flat Road Hwy 609 @ Old Fort Bayou Road Brodie Road Landon Road Widening West Aloha Pass Road Pass Road Pass Road Hwy 613 Gautier Vancleave Road	at Klondyke Road Termini Hwy 603 to Hwy 607 Old Fort Bayou Road intersection at Automall Parkway Coleman Road to 34th Street Iberville Drive McDonnall Drive Hwy 614 Valleywood to US 90	Type Reconstruction Operations Intersection Capacity Reconstruction Intersection Intersection Intersection Intersection Bike/Ped	\$800,000 \$13,742,420 Federal Share \$1,840,567 \$2,243,640 \$432,000 \$1,360,000 \$800,000 \$430,560 \$488,720 \$600,000 \$215,160 \$215,160 \$546,677	\$800,000 \$6,070,830 TMA \$1,840,567 \$1,493,640 \$432,000 \$1,360,000 \$800,000 \$488,720	Non-Urban \$600,000 \$215,160	TAP \$546,677	Safety	Studies	#IPF \$750
Bay St. Louis Long Beach TOTAL PROJECTS FOR F Jurisdiction Hancock County Jackson County Diberville Harrison County Diamondhead Billoxi Jackson County Gautier Bay St Louis TOTAL	28th Street Y 2026 Project Texas Flat Road Hwy 609 @ Old Fort Bayou Road Brodie Road Landon Road Widening West Aloha Pass Road Pass Road Pass Road Hwy 613 Gautier Vancleave Road	at Klondyke Road Termini Hwy 603 to Hwy 607 Old Fort Bayou Road intersection at Automall Parkway Coleman Road to 34th Street Iberville Drive McDonnall Drive Hwy 614 Valleywood to US 90	Type Reconstruction Operations Intersection Capacity Reconstruction Intersection Intersection Intersection Intersection Bike/Ped	\$800,000 \$13,742,420 Federal Share \$1,840,567 \$2,243,640 \$432,000 \$1,360,000 \$800,000 \$430,560 \$488,720 \$600,000 \$215,160 \$215,160 \$546,677	\$800,000 \$6,070,830 TMA \$1,840,567 \$1,493,640 \$432,000 \$1,360,000 \$800,000 \$488,720	Non-Urban \$600,000 \$215,160	TAP \$546,677	Safety	Studies	\$750 \$430
Bay St. Louis Long Beach TOTAL PROJECTS FOR F Jurisdiction Hancock County Jackson County Diberville Harrison County Diamondhead Billoxi Billoxi Billoxi Gautier Bay St Louis TOTAL ILLUSTRATIVE	28th Street Y 2026 Project Texas Flat Road Hwy 609 @ Old Fort Bayou Road Brodie Road Landon Road Widening West Aloha Pass Road Pass Road Pass Road Hwy 613 Gautier Vancleave Road Felicity Street	at Klondyke Road Termini Hwy 603 to Hwy 607 Old Fort Bayou Road intersection at Automall Parkway Coleman Road to 34th Street iberville Drive McDonnall Drive Hwy 614 Valleywood to US 90 Dunbar Avenue to Hollywood Boulevard	Type Reconstruction Operations Intersection Capacity Reconstruction Intersection Intersection Intersection Intersection Bike/Ped Bike/Ped	\$800,000 \$13,742,420 Federal Share \$1,840,567 \$2,243,640 \$432,000 \$1,360,000 \$430,560 \$488,720 \$600,000 \$215,160 \$546,677 \$7,651,829	\$800,000 \$6,070,830 TMA \$1,840,567 \$1,493,640 \$432,000 \$1,360,000 \$800,000 \$488,720	Non-Urban \$600,000 \$215,160 \$815,160	TAP \$546,677 \$546,677	Safety	Studies Studies	\$750 \$430 \$1,180,
Bay St. Louis Long Beach TOTAL PROJECTS FOR F Jurisdiction Hancock County Jackson County Diberville Harrison County Diamondhead Billoxi Billoxi Billoxi Bay St Louis TOTAL ILLUSTRATIVE Jurisdiction	28th Street Y 2026 Project Texas Flat Road Hwy 609 @ Old Fort Bayou Road Brodie Road Landon Road Widening West Aloha Pass Road Pass Road Hwy 613 Gautier Vancleave Road Felicity Street Project	at Klondyke Road Termini Hwy 603 to Hwy 607 Old Fort Bayou Road intersection at Automall Parkway Coleman Road to 34th Street liberville Drive McDonnall Drive Hwy 614 Valleywood to US 90 Dunbar Avenue to Hollywood Boulevard	Type Reconstruction Operations Intersection Capacity Reconstruction Intersection In	\$800,000 \$13,742,420 Federal Share \$1,840,567 \$2,243,640 \$432,000 \$1,360,000 \$800,000 \$430,560 \$488,720 \$600,000 \$215,160 \$546,677 \$7,651,829	\$800,000 \$6,070,830 TMA \$1,840,567 \$1,493,640 \$432,000 \$1,360,000 \$800,000 \$488,720 \$6,414,927	Non-Urban \$600,000 \$215,160	TAP \$546,677 \$546,677	Safety	Studies	\$750 \$430
Bay St. Louis Long Beach TOTAL PROJECTS FOR F Jurisdiction Hancock County Jackson County Diberville Harrison County Diamondhead Biloxi Jackson County Gautier Bay St Louis TOTAL LILUSTRATIVE Jurisdiction Gulfport	28th Street Y 2026 Project Texas Flat Road Hwy 609 @ Old Fort Bayou Road Brodie Road Landon Road Widening West Aloha Pass Road Pass Road Hwy 613 Gautier Vancleave Road Felicity Street Project Washington Avenue	at Klondyke Road Termini Hwy 603 to Hwy 607 Old Fort Bayou Road intersection at Automall Parkway Coleman Road to 34th Street Iberville Drive McDonnall Drive Hwy 614 Valleywood to US 90 Dunbar Avenue to Hollywood Boulevard Termini Airport Road and South Vista Drive	Type Reconstruction Operations Intersection Capacity Reconstruction Intersection Intersection Intersection Intersection Bike/Ped Bike/Ped Type Capacity	\$800,000 \$13,742,420 Federal Share \$1,840,567 \$2,243,640 \$482,000 \$1,360,000 \$480,560 \$488,720 \$600,000 \$215,160 \$546,677 \$7,651,829 Federal Share \$2,800,000	\$800,000 \$6,070,830 TMA \$1,840,567 \$1,493,640 \$432,000 \$1,360,000 \$800,000 \$488,720 \$6,414,927 TMA \$2,800,000	Non-Urban \$600,000 \$215,160 \$815,160	TAP \$546,677 \$546,677	Safety	Studies Studies	\$750 \$430 \$1,180,
Bay St. Louis Long Beach TOTAL PROJECTS FOR F Jurisdiction Hancock County Jackson County Diberville Harrison County Dilamondhead Billoxi Billoxi Jackson County Gautier Bay St Louis TOTAL ILLUSTRATIVE Jurisdiction Gulfport Gulfport	28th Street Y 2026 Project Texas Flat Road Hwy 609 @ Old Fort Bayou Road Brodie Road Landon Road Widening West Aloha Pass Road Pass Road Hwy 613 Gautier Vancleave Road Felicity Street Project Washington Avenue Airport Road	at Klondyke Road Termini Hwy 603 to Hwy 607 Old Fort Bayou Road intersection at Automall Parkway Coleman Road to 34th Street liberville Drive McDonnali Drive Hwy 614 Valleywood to US 90 Dunbar Avenue to Hollywood Boulevard Termini Airport Road and South Vista Drive East end of 4-lane to Washington Avenue	Type Reconstruction Operations Intersection Capacity Reconstruction Intersection Intersection Intersection Bike/Ped Bike/Ped Type Capacity Capacity Capacity Capacity	\$800,000 \$13,742,420 Federal Share \$1,840,567 \$2,248,640 \$432,000 \$1,360,000 \$430,560 \$488,720 \$600,000 \$215,160 \$546,677 \$7,651,829 Federal Share \$2,800,000 \$4,000,000	\$800,000 \$6,070,830 TMA \$1,840,567 \$1,493,640 \$432,000 \$800,000 \$488,720 \$6,414,927 TMA \$2,800,000 \$4,000,000	Non-Urban \$600,000 \$215,160 \$815,160	TAP \$546,677 \$546,677	Safety	Studies Studies	\$750 \$430 \$1,180,
Bay St. Louis Long Beach TOTAL PROJECTS FOR F Jurisdiction Hancock County Jackson County Diberville Harrison County Diamondhead Billoxi Billoxi Billoxi Bay St Louis TOTAL ILLUSTRATIVE Jurisdiction Gulfport Gulfport Gulfport Gulfport	28th Street Y 2026 Project Texas Flat Road Hwy 609 @ Old Fort Bayou Road Brodie Road Landon Road Widening West Aloha Pass Road Pass Road Hwy 613 Gautier Vancleave Road Felicity Street Project Washington Avenue Airport Road Oneal Road	at Klondyke Road Termini Hwy 603 to Hwy 607 Old Fort Bayou Road intersection at Automall Parkway Coleman Road to 34th Street Iberville Drive McDonnall Drive Hwy 614 Valleywood to US 90 Dunbar Avenue to Hollywood Boulevard Termini Airport Road and South Vista Drive East end of 4-lane to Washington Avenue Three Rivers Road	Intersection Type Reconstruction Operations Intersection Capacity Reconstruction Intersection Intersection Intersection Intersection Bike/Ped Bike/Ped Type Capacity Capacity Intersection	\$800,000 \$13,742,420 Federal Share \$1,840,567 \$2,243,640 \$432,000 \$430,000 \$480,000 \$480,560 \$488,720 \$600,000 \$215,160 \$546,677 \$7,651,829 Federal Share \$2,800,000 \$4,000,000 \$4,000,000 \$4,000,000 \$4,000,000	\$800,000 \$6,070,830 TMA \$1,840,567 \$1,493,640 \$432,000 \$1,360,000 \$800,000 \$488,720 TMA \$2,800,000 \$4,000,000 \$4,000,000 \$4,000,000 \$4,000,000	Non-Urban \$600,000 \$215,160 \$815,160	TAP \$546,677 \$546,677	Safety	Studies Studies	\$750 \$430 \$1,180,
Bay St. Louis Long Beach TOTAL PROJECTS FOR F Jurisdiction Hancock County Jackson County Jackson County Diberville Harrison County Diamondhead Billoxi Billoxi Jackson County Gautier Bay St Louis TOTAL ILLUSTRATIVE Jurisdiction Gulfport Gulfport Gulfport Gulfport	28th Street Y 2026 Project Texas Flat Road Hwy 609 @ Old Fort Bayou Road Brodie Road Landon Road Widening West Aloha Pass Road Pass Road Hwy 613 Gautier Vancleave Road Felicity Street Project Washington Avenue Airport Road Oneal Road US 49	at Klondyke Road Termini Hwy 603 to Hwy 607 Old Fort Bayou Road intersection at Automall Parkway Coleman Road to 34th Street liberville Drive McDonnali Drive Hwy 614 Valleywood to US 90 Dunbar Avenue to Hollywood Boulevard Termini Airport Road and South Vista Drive East end of 4-lane to Washington Avenue	Type Reconstruction Operations Intersection Capacity Reconstruction Intersection Intersection Intersection Bike/Ped Type Capacity Capacit	\$800,000 \$13,742,420 Federal Share \$1,840,567 \$2,243,640 \$482,000 \$13,60,000 \$480,560 \$488,720 \$600,000 \$215,160 \$546,677 \$7,651,829 Federal Share \$2,800,000 \$4,000,000 \$4,000,000 \$440,000 \$2,162,720	\$800,000 \$6,070,830 TMA \$1,840,567 \$1,493,640 \$482,000 \$800,000 \$488,720 \$6,414,927 TMA \$2,800,000 \$4,000,000 \$4,400,000 \$2,162,720	Non-Urban \$600,000 \$215,160 \$815,160	TAP \$546,677 \$546,677	Safety	Studies Studies	\$750 \$430 \$1,180,
Bay St. Louis Long Beach TOTAL PROJECTS FOR F Jurisdiction Hancock County lackson County Diberville Harrison County Diamondhead Billoxi Billoxi Backson County Gautier Bay St Louis TOTAL ILLUSTRATIVE Jurisdiction Gulfport Gulfport Gulfport Gulfport Gulfport	28th Street Y 2026 Project Texas Flat Road Hwy 609 @ Old Fort Bayou Road Brodie Road Landon Road Widening West Aloha Pass Road Pass Road Hwy 613 Gautier Vancleave Road Felicity Street Project Washington Avenue Airport Road Oneal Road	at Klondyke Road Termini Hwy 603 to Hwy 607 Old Fort Bayou Road intersection at Automall Parkway Coleman Road to 34th Street Iberville Drive McDonnall Drive Hwy 614 Valleywood to US 90 Dunbar Avenue to Hollywood Boulevard Termini Airport Road and South Vista Drive East end of 4-lane to Washington Avenue Three Rivers Road	Intersection Type Reconstruction Operations Intersection Capacity Reconstruction Intersection Intersection Intersection Intersection Bike/Ped Bike/Ped Type Capacity Capacity Intersection	\$800,000 \$13,742,420 Federal Share \$1,840,567 \$2,248,640 \$432,000 \$1,360,000 \$430,560 \$488,720 \$600,000 \$215,160 \$546,677 \$7,651,829 Federal Share \$2,800,000 \$4,000,000 \$440,000 \$2162,720 \$600,000	\$800,000 \$6,070,830 TMA \$1,840,567 \$1,493,640 \$432,000 \$1,360,000 \$800,000 \$488,720 TMA \$2,800,000 \$4,000,000 \$4,000,000 \$4,000,000 \$4,000,000	Non-Urban \$600,000 \$215,160 \$815,160	TAP \$546,677 \$546,677	Safety	Studies Studies	\$43C
Bay St. Louis Long Beach TOTAL PROJECTS FOR F Jurisdiction Hancock County Jackson County Jackson County Diberville Harrison County Diamondhead Billoxi Jackson County Gautier Bay St Louis TOTAL ILLUSTRATIVE Jurisdiction Gulfport Gulfport Gulfport Long Beach	28th Street Y 2026 Project Texas Flat Road Hwy 609 @ Old Fort Bayou Road Brodie Road Landon Road Widening West Aloha Pass Road Pass Road Hwy 613 Gautier Vancleave Road Felicity Street Project Washington Avenue Airport Road Oneal Road US 49	at Klondyke Road Termini Hwy 603 to Hwy 607 Old Fort Bayou Road intersection at Automall Parkway Coleman Road to 34th Street Iberville Drive McDonnall Drive Hwy 614 Valleywood to US 90 Dunbar Avenue to Hollywood Boulevard Termini Airport Road and South Vista Drive East end of 4-lane to Washington Avenue Three Rivers Road Creosote Road to Turkey Creek	Type Reconstruction Operations Intersection Capacity Reconstruction Intersection Intersection Intersection Bike/Ped Type Capacity Capacit	\$800,000 \$13,742,420 Federal Share \$1,840,567 \$2,243,640 \$482,000 \$13,60,000 \$480,560 \$488,720 \$600,000 \$215,160 \$546,677 \$7,651,829 Federal Share \$2,800,000 \$4,000,000 \$4,000,000 \$440,000 \$2,162,720	\$800,000 \$6,070,830 TMA \$1,840,567 \$1,493,640 \$482,000 \$800,000 \$488,720 \$6,414,927 TMA \$2,800,000 \$4,000,000 \$4,400,000 \$2,162,720	Non-Urban \$600,000 \$215,160 \$815,160	TAP \$546,677 \$546,677	Safety	Studies Studies	\$43C
Bay St. Louis Long Beach TOTAL PROJECTS FOR F Jurisdiction Hancock County Backson County Diberville Harrison County Diamondhead Billoxi Billo	28th Street Y 2026 Project Texas Flat Road Hwy 609 @ Old Fort Bayou Road Brodie Road Landon Road Widening West Aloha Pass Road Pass Road Hwy 613 Gautier Vancleave Road Felicity Street Project Washington Avenue Airport Road Oneal Road Us 49 Pineville Road PH III	at Klondyke Road Termini Hwy 603 to Hwy 607 Old Fort Bayou Road intersection at Automall Parkway Coleman Road to 34th Street Iberville Drive McDonnall Drive Hwy 614 Valleywood to US 90 Dunbar Avenue to Hollywood Boulevard Termini Airport Road and South Vista Drive East end of 4-lane to Washington Avenue Three Rivers Road Creosote Road to Turkey Creek	Type Reconstruction Operations Intersection Capacity Reconstruction Intersection Intersection Intersection Intersection Bike/Ped Bike/Ped Type Capacity Capacity Intersection Bike/Ped Bike/Ped Bike/Ped Bike/Ped	\$800,000 \$13,742,420 Federal Share \$1,840,567 \$2,243,640 \$432,000 \$430,560 \$483,720 \$600,000 \$430,560 \$488,720 \$600,000 \$215,160 \$546,677 \$7,651,829 Federal Share \$2,800,000 \$4,000,000 \$440,000 \$2,162,720 \$600,000 \$934,054	\$800,000 \$6,070,830 TMA \$1,840,567 \$1,493,640 \$432,000 \$1,360,000 \$800,000 \$488,720 TMA \$2,800,000 \$4,000,000 \$440,000 \$2,162,720 \$600,000 \$756,373	Non-Urban \$600,000 \$215,160 \$815,160	TAP \$546,677 \$546,677	Safety	Studies Studies	\$750 \$430 \$1,180,
Bay St. Louis Long Beach TOTAL PROJECTS FOR F Jurisdiction Hancock County Jackson County Diamondhead Billoxi Billoxi Jackson County Gautier Bay St Louis TOTAL ILLUSTRATIVE Jurisdiction Gulfport Gulfp	28th Street Y 2026 Project Texas Flat Road Hwy 609 @ Old Fort Bayou Road Brodie Road Landon Road Widening West Aloha Pass Road Pass Road Hwy 613 Gautier Vancleave Road Felicity Street Project Washington Avenue Airport Road Oneal Road US 49 Pineville Road PH III Reily Road Beatline Road Beatline Road	at Klondyke Road Termini Hwy 603 to Hwy 607 Old Fort Bayou Road intersection at Automall Parkway Coleman Road to 34th Street Iberville Drive McDonnall Drive Hwy 614 Valleywood to US 90 Dunbar Avenue to Hollywood Boulevard Termini Airport Road and South Vista Drive East end of 4-lane to Washington Avenue Three Rivers Road Creosote Road to Turkey Creek Seal Avenue to Railroad Street	Intersection Type Reconstruction Operations Intersection Capacity Reconstruction Intersection Bike/Ped Bike/Ped Bike/Ped Intersection Bike/Ped Intersection	\$800,000 \$13,742,420 Federal Share \$1,840,567 \$2,243,640 \$432,000 \$1,360,000 \$400,560 \$488,720 \$600,000 \$215,160 \$215,160 \$546,677 \$7,651,829 Federal Share \$2,800,000 \$400,000 \$40,000 \$40,000 \$21,62,720 \$600,000 \$21,62,720 \$600,000 \$23,000,000 \$240,000 \$23,000,000 \$240,000 \$23,000,000 \$240,000 \$23,000,000 \$240,000 \$23,000,000 \$240,000 \$23,000,000 \$240,000 \$23,000,000 \$240,000 \$23,000,000 \$240,00	\$800,000 \$6,070,830 TMA \$1,840,567 \$1,493,640 \$432,000 \$1,360,000 \$800,000 \$488,720 TMA \$2,800,000 \$4,000,000 \$4,000,000 \$2,162,720 \$600,000 \$756,373 \$287,750	Non-Urban \$600,000 \$215,160 \$815,160	TAP \$546,677 \$546,677	Safety	Studies Studies	\$430 \$430 \$1,180,
Bay St. Louis Long Beach TOTAL PROJECTS FOR F Jurisdiction Hancock County Jackson County Diberville Harrison County Diamondhead Billoxi Jackson County Gautier Bay St Louis TOTAL LUSTRATIVE Jurisdiction Gulfport Gulfport Gulfport Long Beach	28th Street Y 2026 Project Texas Flat Road Hwy 609 @ Old Fort Bayou Road Brodie Road Landon Road Widening West Aloha Pass Road Pass Road Hwy 613 Gautier Vancleave Road Felicity Street Project Washington Avenue Airport Road Oneal Road Us 49 Pineville Road PH III Reily Road Beatline Road Klondyke, RR, Jeff Davis roundabouts	at Klondyke Road Termini Hwy 603 to Hwy 607 Old Fort Bayou Road intersection at Automall Parkway Coleman Road to 34th Street Iberville Drive McDonnali Drive Hwy 614 Valleywood to US 90 Dunbar Avenue to Hollywood Boulevard Termini Airport Road and South Vista Drive East end of 4-lane to Washington Avenue Three Rivers Road Creosote Road to Turkey Creek Seal Avenue to Railroad Street	Intersection Type Reconstruction Operations Intersection Capacity Reconstruction Intersection Intersection Intersection Bike/Ped Bike/Ped Type Capacity Capacity Capacity Capacity Intersection Bike/Ped Bike/Ped Intersection	\$800,000 \$13,742,420 Federal Share \$1,840,567 \$2,243,640 \$432,000 \$13,60,000 \$480,560 \$488,720 \$600,000 \$215,160 \$546,677 \$7,651,829 Federal Share \$2,800,000 \$4,000,000 \$4,000,000 \$2,162,720 \$600,000 \$34,054 \$287,750 \$5542,800	\$800,000 \$6,070,830 TMA \$1,840,567 \$1,493,640 \$432,000 \$1,360,000 \$800,000 \$488,720 TMA \$2,800,000 \$4,000,000 \$440,000 \$2,162,720 \$600,000 \$756,373	Non-Urban \$600,000 \$215,160 \$815,160	\$546,677 \$546,677 TAP	Safety	Studies Studies	\$430 \$430 \$1,180,
Bay St. Louis Long Beach TOTAL PROJECTS FOR F Jurisdiction Hancock County Backson County Diberville Harrison County Diamondhead Billoxi Backson County Gautier Bay St Louis TOTAL ILLUSTRATIVE Jurisdiction Gulfport Gulfport Gulfport Gulfport Gulfport Long Beach Ocean Springs Long Beach Bay St Louis Bay St Louis Bach Bay St Louis	28th Street Y 2026 Project Texas Flat Road Hwy 609 @ Old Fort Bayou Road Brodie Road Landon Road Widening West Aloha Pass Road Pass Road Hwy 613 Gautier Vancleave Road Felicity Street Project Washington Avenue Airport Road Oneal Road US 49 Pineville Road PH III Reily Road Beatline Road Klondyke, RR, Jeff Davis roundabouts Seube Street	Termini Hwy 603 to Hwy 607 Old Fort Bayou Road intersection at Automall Parkway Coleman Road to 34th Street liberville Drive McDonnall Drive Hwy 614 Valleywood to US 90 Dunbar Avenue to Hollywood Boulevard Termini Airport Road and South Vista Drive East end of 4-lane to Washington Avenue Three Rivers Road Creosote Road to Turkey Creek Seal Avenue to Railroad Street Washington Street to Old Spanish Trail	Intersection Type Reconstruction Operations Intersection Capacity Reconstruction Intersection Intersection Intersection Bike/Ped Bike/Ped Type Capacity Capacity Capacity Intersection Bike/Ped Bike/Ped Intersection Bike/Ped Intersection Bike/Ped Bike/Ped Intersection Bike/Ped	\$800,000 \$13,742,420 Federal Share \$1,840,567 \$2,243,640 \$432,000 \$1,360,000 \$430,560 \$488,720 \$600,000 \$215,160 \$546,677 \$7,651,829 Federal Share \$2,800,000 \$4,000,000 \$4,000,000 \$215,162,720 \$600,000 \$2482,800,000 \$2482,800,000 \$2482,800,000 \$2482,800,000 \$2482,800,000 \$2482,800,000 \$2482,800,000 \$2482,800	\$800,000 \$6,070,830 TMA \$1,840,567 \$1,493,640 \$432,000 \$1,360,000 \$800,000 \$488,720 TMA \$2,800,000 \$4,000,000 \$4,000,000 \$2,162,720 \$600,000 \$756,373 \$287,750	Non-Urban \$600,000 \$215,160 \$815,160	TAP \$546,677 \$546,677 TAP \$482,126	Safety	Studies Studies	\$430 \$430 \$1,180,
Bay St. Louis Long Beach TOTAL PROJECTS FOR F Jurisdiction Hancock County Jackson County Jackson County Diamondhead Billoxi Jackson County Gautier Bay St Louis TOTAL JULISTRATIVE Jurisdiction Gulfport Gulfpor	28th Street Y 2026 Project Texas Flat Road Hwy 609 @ Old Fort Bayou Road Brodie Road Landon Road Widening West Aloha Pass Road Pass Road Hwy 613 Gautier Vancleave Road Felicity Street Project Washington Avenue Airport Road Oneal Road US 49 Pineville Road PH III Reily Road Beatline Road Klondyke, RR, Jeff Davis roundabouts Seube Street Texas Flat Road	at Klondyke Road Termini Hwy 603 to Hwy 607 Old Fort Bayou Road intersection at Automall Parkway Coleman Road to 34th Street Iberville Drive McDonnall Drive Hwy 614 Valleywood to US 90 Dunbar Avenue to Hollywood Boulevard Termini Airport Road and South Vista Drive East end of 4-lane to Washington Avenue Three Rivers Road Creosote Road to Turkey Creek Seal Avenue to Railroad Street Washington Street to Old Spanish Trail McCloud Park to Hancock Co School	Intersection Type Reconstruction Operations Intersection Capacity Reconstruction Intersection Intersection Intersection Sike/Ped Bike/Ped Dapacity Capacity Intersection Sike/Ped Bike/Ped Intersection Intersection Sike/Ped Dapacity Intersection Sike/Ped Dapacity Intersection Sike/Ped Dapacity Intersection Intersection Intersection Intersection Intersection Intersection Dike/Ped Pathway	\$800,000 \$13,742,420 Federal Share \$1,840,567 \$2,243,640 \$432,000 \$430,000 \$480,000 \$488,720 \$600,000 \$215,160 \$546,677 \$7,651,829 Federal Share \$2,800,000 \$4,000,000 \$4,000,000 \$2,162,720 \$600,000 \$934,054 \$287,750 \$542,800 \$948,054 \$287,750 \$542,800 \$482,126 \$755,565	\$800,000 \$6,070,830 TMA \$1,840,567 \$1,493,640 \$432,000 \$1,360,000 \$800,000 \$488,720 TMA \$2,800,000 \$4,000,000 \$4,000,000 \$2,162,720 \$600,000 \$756,373 \$287,750	Non-Urban \$600,000 \$215,160 \$815,160	\$546,677 \$546,677 \$546,677 TAP	Safety	Studies Studies	\$430 \$430 \$1,180,
Bay St. Louis Long Beach TOTAL PROJECTS FOR F Jurisdiction Hancock County Jackson County Diamondhead Billoxi Jackson County Diamondhead Billoxi Jackson County Gautier Bay St Louis TOTAL Jurisdiction Gulfport Jurisdiction Gulfport Gulfport Gulfport Jurisdiction Gulfport Gulfport Jurisdiction Gulfpor	28th Street Y 2026 Project Texas Flat Road Hwy 609 @ Old Fort Bayou Road Brodie Road Landon Road Widening West Aloha Pass Road Pass Road Hwy 613 Gautier Vancleave Road Felicity Street Project Washington Avenue Airport Road Oneal Road US 49 Pineville Road PH III Reily Road Beatline Road Klondyke, RR, Jeff Davis roundabouts Seube Street Texas Flat Road St. Joseph Street	at Klondyke Road Termini Hwy 603 to Hwy 607 Old Fort Bayou Road intersection at Automall Parkway Coleman Road to 34th Street Iberville Drive McDonnall Drive Hwy 614 Valleywood to US 90 Dunbar Avenue to Hollywood Boulevard Termini Airport Road and South Vista Drive East end of 4-lane to Washington Avenue Three Rivers Road Creosote Road to Turkey Creek Seal Avenue to Railroad Street 28th Street Washington Street to Old Spanish Trail McCloud Park to Hancock Co School Herlihy Street, Old Spanish Trail	Intersection Type Reconstruction Operations Intersection Capacity Reconstruction Intersection Intersection Intersection Bike/Ped Bike/Ped Type Capacity Capacity Capacity Intersection Bike/Ped Bike/Ped Bike/Ped Bike/Ped Bike/Ped Bike/Ped Bike/Ped Intersection Intersection Bike/Ped Bike/Ped Bike/Ped Bike/Ped Bike/Ped Bike/Ped Bike/Ped Bike/Ped Bike/Ped	\$800,000 \$13,742,420 Federal Share \$1,840,567 \$2,243,640 \$482,000 \$13,60,000 \$480,560 \$488,720 \$600,000 \$215,160 \$546,677 \$7,651,829 Federal Share \$2,800,000 \$4,000,000 \$4,000,000 \$216,2720 \$600,000 \$2,162,720 \$600,000 \$34,054 \$287,750 \$542,800 \$542,800 \$555,565 \$555,565 \$500,000	\$800,000 \$6,070,830 TMA \$1,840,567 \$1,493,640 \$482,000 \$800,000 \$800,000 \$488,720 TMA \$2,800,000 \$4,000,000 \$4,000,000 \$2,162,720 \$600,000 \$755,373 \$287,750 \$542,800	Non-Urban \$600,000 \$215,160 \$815,160	TAP \$546,677 \$546,677 TAP \$482,126	Safety	Studies Studies	\$43C
Bay St. Louis .ong Beach TOTAL PROJECTS FOR F Jurisdiction Hancock County lackson County Diamondhead Billoxi	28th Street Y 2026 Project Texas Flat Road Hwy 609 @ Old Fort Bayou Road Brodie Road Landon Road Widening West Aloha Pass Road Pass Road Hwy 613 Gautier Vancleave Road Felicity Street Project Washington Avenue Airport Road Oneal Road US 49 Pineville Road PH III Reily Road Beatline Road Klondyke, RR, Jeff Davis roundabouts Seube Street Texas Flat Road	at Klondyke Road Termini Hwy 603 to Hwy 607 Old Fort Bayou Road intersection at Automall Parkway Coleman Road to 34th Street Iberville Drive McDonnall Drive Hwy 614 Valleywood to US 90 Dunbar Avenue to Hollywood Boulevard Termini Airport Road and South Vista Drive East end of 4-lane to Washington Avenue Three Rivers Road Creosote Road to Turkey Creek Seal Avenue to Railroad Street Washington Street to Old Spanish Trail McCloud Park to Hancock Co School Herlihy Street, Old Spanish Trail North Street	Intersection Type Reconstruction Operations Intersection Capacity Reconstruction Intersection Intersection Intersection Sike/Ped Bike/Ped Dapacity Capacity Intersection Sike/Ped Bike/Ped Intersection Intersection Sike/Ped Dapacity Intersection Sike/Ped Dapacity Intersection Sike/Ped Dapacity Intersection Intersection Intersection Intersection Intersection Intersection Dike/Ped Pathway	\$800,000 \$13,742,420 Federal Share \$1,840,567 \$2,243,640 \$432,000 \$1,360,000 \$430,560 \$488,720 \$600,000 \$215,160 \$546,677 \$7,651,829 Federal Share \$2,800,000 \$4,000,000 \$4,000,000 \$4,000,000 \$215,160 \$54,000,000 \$4,000,000 \$4,000,000 \$4,000,000 \$2,162,720 \$600,000 \$934,054 \$287,750 \$542,800 \$482,126 \$755,565 \$500,000 \$487,800	\$800,000 \$6,070,830 TMA \$1,840,567 \$1,493,640 \$432,000 \$800,000 \$488,720 \$6,414,927 TMA \$2,800,000 \$4,000,000 \$4,000,000 \$2,162,720 \$600,000 \$756,373 \$287,750 \$542,800	Non-Urban \$600,000 \$215,160 \$815,160	\$546,677 \$546,677 \$546,677 TAP	Safety	Studies Studies	\$430 \$430 \$1,180,
Bay St. Louis Long Beach FOTAL PROJECTS FOR F Jurisdiction Hancock County Backson County Diamondhead Billoxi Backson County Backson County Bautier Bay St. Louis FOTAL LLUSTRATIVE Jurisdiction Bulfport Bulfport Bulfport Bulfport Long Beach Long Beach Bay St. Louis Backson County Backson Co	28th Street Y 2026 Project Texas Flat Road Hwy 609 @ Old Fort Bayou Road Brodie Road Landon Road Widening West Aloha Pass Road Pass Road Hwy 613 Gautier Vancleave Road Felicity Street Project Washington Avenue Airport Road Oneal Road US 49 Pineville Road PH III Reily Road Beatline Road Klondyke, RR, Jeff Davis roundabouts Seube Street Texas Flat Road St. Joseph Street	at Klondyke Road Termini Hwy 603 to Hwy 607 Old Fort Bayou Road intersection at Automall Parkway Coleman Road to 34th Street Iberville Drive McDonnall Drive Hwy 614 Valleywood to US 90 Dunbar Avenue to Hollywood Boulevard Termini Airport Road and South Vista Drive East end of 4-lane to Washington Avenue Three Rivers Road Creosote Road to Turkey Creek Seal Avenue to Railroad Street 28th Street Washington Street to Old Spanish Trail McCloud Park to Hancock Co School Herlihy Street, Old Spanish Trail	Intersection Type Reconstruction Operations Intersection Capacity Reconstruction Intersection Intersection Intersection Bike/Ped Bike/Ped Type Capacity Capacity Capacity Intersection Bike/Ped Bike/Ped Bike/Ped Bike/Ped Bike/Ped Bike/Ped Bike/Ped Intersection Intersection Bike/Ped Bike/Ped Bike/Ped Bike/Ped Bike/Ped Bike/Ped Bike/Ped Bike/Ped Bike/Ped	\$800,000 \$13,742,420 Federal Share \$1,840,567 \$2,243,640 \$482,000 \$13,60,000 \$480,560 \$488,720 \$600,000 \$215,160 \$546,677 \$7,651,829 Federal Share \$2,800,000 \$4,000,000 \$4,000,000 \$216,2720 \$600,000 \$2,162,720 \$600,000 \$34,054 \$287,750 \$542,800 \$542,800 \$555,565 \$555,565 \$500,000	\$800,000 \$6,070,830 TMA \$1,840,567 \$1,493,640 \$482,000 \$800,000 \$800,000 \$488,720 TMA \$2,800,000 \$4,000,000 \$4,000,000 \$2,162,720 \$600,000 \$755,373 \$287,750 \$542,800	Non-Urban \$600,000 \$215,160 \$815,160	\$546,677 \$546,677 \$546,677 TAP	Safety	Studies Studies	\$430 \$430 \$1,180,
Bay St. Louis Long Beach TOTAL PROJECTS FOR F Jurisdiction Hancock County Hancock County Hardson County Harrison County Harr	Y 2026 Project Texas Flat Road Hwy 609 @ Old Fort Bayou Road Brodie Road Landon Road Widening West Aloha Pass Road Pass Road Hwy 613 Gautier Vancleave Road Felicity Street Project Washington Avenue Airport Road Oneal Road Us 49 Pineville Road PH III Reily Road Beatline Road Klondyke, RR, Jeff Davis roundabouts Seube Street Texas Flat Road St. Joseph Street Henderson Avenue	at Klondyke Road Termini Hwy 603 to Hwy 607 Old Fort Bayou Road intersection at Automall Parkway Coleman Road to 34th Street Iberville Drive McDonnall Drive Hwy 614 Valleywood to US 90 Dunbar Avenue to Hollywood Boulevard Termini Airport Road and South Vista Drive East end of 4-lane to Washington Avenue Three Rivers Road Creosote Road to Turkey Creek Seal Avenue to Railroad Street Washington Street to Old Spanish Trail McCloud Park to Hancock Co School Herlihy Street, Old Spanish Trail North Street MGCCC	Intersection Type Reconstruction Operations Intersection Capacity Reconstruction Intersection Intersection Intersection Intersection Sike/Ped Bike/Ped Type Capacity Capacity Intersection Sike/Ped Bike/Ped Intersection Sike/Ped Pathway Sike/Ped Pathway Sike/Ped Intersection	\$800,000 \$13,742,420 Federal Share \$1,840,567 \$2,243,640 \$432,000 \$430,560 \$483,720 \$600,000 \$440,560 \$546,677 \$7,651,829 Federal Share \$2,800,000 \$440,000 \$440,000 \$215,160 \$545,677 \$7,651,829	\$800,000 \$6,070,830 TMA \$1,840,567 \$1,493,640 \$432,000 \$800,000 \$488,720 \$6,414,927 TMA \$2,800,000 \$4,000,000 \$4,000,000 \$2,162,720 \$600,000 \$756,373 \$287,750 \$542,800	Non-Urban \$600,000 \$215,160 \$815,160	\$546,677 \$546,677 \$546,677 TAP	Safety	Studies Studies	\$430 \$430 \$1,180,
Bay St. Louis Long Beach FOTAL PROJECTS FOR F Jurisdiction Hancock County Backson County Diamondhead Billoxi Backson County Backson County Bautier Bay St. Louis FOTAL LLUSTRATIVE Jurisdiction Bulfport Bulfport Bulfport Bulfport Long Beach Long Beach Bay St. Louis Backson County Backson Co	28th Street Y 2026 Project Texas Flat Road Hwy 609 @ Old Fort Bayou Road Brodie Road Landon Road Widening West Aloha Pass Road Pass Road Hwy 613 Gautier Vancleave Road Felicity Street Project Washington Avenue Airport Road Oneal Road US 49 Pineville Road PH III Reily Road Beatline Road Klondyke, RR, Jeff Davis roundabouts Seube Street Texas Flat Road St. Joseph Street Henderson Avenue Pass Road	at Klondyke Road Termini Hwy 603 to Hwy 607 Old Fort Bayou Road intersection at Automall Parkway Coleman Road to 34th Street Iberville Drive McDonnall Drive Hwy 614 Valleywood to US 90 Dunbar Avenue to Hollywood Boulevard Termini Airport Road and South Vista Drive East end of 4-lane to Washington Avenue Three Rivers Road Creosote Road to Turkey Creek Seal Avenue to Railroad Street Washington Street to Old Spanish Trail McCloud Park to Hancock Co School Herlihy Street, Old Spanish Trail North Street	Intersection Type Reconstruction Operations Intersection Capacity Reconstruction Intersection Intersection Bike/Ped Intersection Bike/Ped Bike/Ped Intersection Bike/Ped Bike/Ped Intersection Bike/Ped Intersection Bike/Ped Intersection Bike/Ped Intersection	\$800,000 \$13,742,420 Federal Share \$1,840,567 \$2,243,640 \$432,000 \$1,360,000 \$430,560 \$488,720 \$600,000 \$215,160 \$546,677 \$7,651,829 Federal Share \$2,800,000 \$4,000,000 \$4,000,000 \$4,000,000 \$215,160 \$54,000,000 \$4,000,000 \$4,000,000 \$4,000,000 \$2,162,720 \$600,000 \$934,054 \$287,750 \$542,800 \$482,126 \$755,565 \$500,000 \$487,800	\$800,000 \$6,070,830 TMA \$1,840,567 \$1,493,640 \$432,000 \$1,360,000 \$800,000 \$488,720 TMA \$2,800,000 \$4,000,000 \$4,000,000 \$4,000,000 \$2,162,720 \$600,000 \$756,373 \$287,750 \$542,800	Non-Urban \$600,000 \$215,160 \$815,160	\$546,677 \$546,677 \$546,677 TAP	Safety	Studies Studies	\$430 \$430 \$1,180,





County	Hancock County	Agency	Bay St Louis	
Improvement Type	Pedestrian		Route	Washington Street
Project Termini	Old Spanish Trail to St Francis Street			
Project Description	Sidewalks			



FY	Source	Phase	Federal	Local	Total
2022	TMA	CON	\$120,000	\$30,000	\$150,000
	Pro	oject Totals	\$120,000	\$30,000	\$150,000

	Project Notes							
Action	Add to TIP	Date	8/23/2018	Туре	Amend			
Remarks			-	-				
Action	Move FY	Date	3/30/2022	Туре	Mod			
Remarks	Move from 2020 to 202	22						
Action		Date		Туре				
Remarks								
Action		Date		Type				
Remarks								
Action		Date		Type				
Remarks								
Action		Date		Type				
Remarks								
Action		Date		Type				
Remarks								
Action		Date		Type				
Remarks								
Action		Date		Type				
Remarks								
Action		Date		Туре				
Remarks								

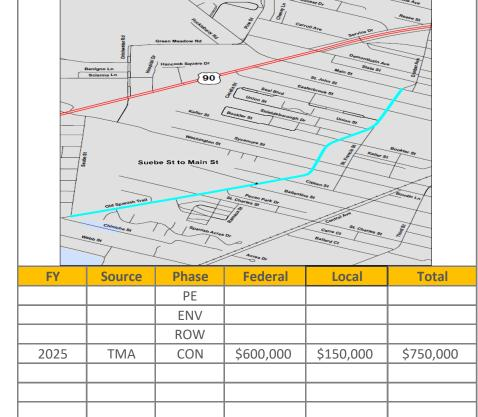


County		Hancock				Agency	Bay St Louis			
Improvem	ent Type	Operations					Route	Highway 603		
Project Te	rmini	Interstate 1	LO to United S	tates 90						
Project De	escription	Project will	extend the le	ngth of turnin	g lanes, improv	ring roadway	safety and traffic flo	ow.		
	10		Dian	nondhead			Pr	oject Notes		
				TS Z		Action	Add to TIP	Date 8/1/202	20 Type	Amend
		Bay St. Louis		3		Remarks	\$180,000			
			AE.			Action	Cost increase	Date 8/4/202	22 Type	Amend
	603	1/1	NAME OF THE PROPERTY OF THE PR	21.15		Remarks	Add \$220K to proje	ect from 2022 call fo	r projects	
-		Interst	ate 10 to Highway 90			Action		Date	Туре	
6	THE P				7)	Remarks				
Ø						Action		Date	Type	
	22					Remarks				
		五百	1			Action		Date	Туре	
		∄∏∏		Waveland		Remarks				
	F	11111	MELL	Waveland	-5	Action		Date	Туре	
FY	Source	Phase	Federal	Local	Total	Remarks				
		PE				Action		Date	Туре	
		ENV				Remarks				_
		ROW				Action		Date	Type	
2025	TMA	CON	\$400,000	\$100,000	\$500,000	Remarks				
						Action		Date	Туре	
						Remarks				
						Action		Date	Type	
	Pr	oject Totals	\$400,000	\$100,000	\$500,000	Remarks				





County	Hancock	Agency	Bay St Louis				
Improvement Type	Lighting		Route	Old Spanish Trail			
Project Termini	Seube Street to Main Street						
Project Description	This project is to increase vehicular and pedestrain saf in Bay Saint Louis.	ety by lightir	ng an existing sidewalk	on a major transportation connection			



\$600,000

\$150,000

\$750,000

Project Totals

Project Notes							
Action	Add to TIP	Date	8/1/2020	Туре	Amend		
Remarks	\$600,000			/ 1			
Action		Date		Type			
Remarks							
Action		Date		Type			
Remarks							
Action		Date		Туре			
Remarks							
Action		Date		Туре			
Remarks							
Action		Date		Type			
Remarks							
Action		Date		Type			
Remarks							
Action		Date		Type			
Remarks							
Action		Date		Type			
Remarks							
Action		Date		Type			
Remarks							

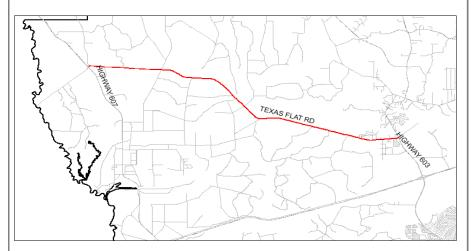




County		Hancock Co	ounty			Agency	Hancock County				
mprovem	ent Type	Maintenan	ce				Route	Lakesh	ore Road		
Project Te		Lower Bay	Road to Beach	n Road							
Project De	scription	Patching, le	eveling, overla	y, striping and	d signage. Proje	ct Length: 2.	3 miles				
Lower Rif	r Bay Rd	Cerbon France Rd	Wiley Rd	1	Exp		P	Project No	tes		
	Realition P. C.	ತ ancock Coun	· ·			Action	Add to TIP	Date	8/1/2020	Туре	Amend
	, ,		· ·	a a		Remarks	\$480,000				
	24	727				Action		Date		Туре	
	SIMM SI	Road 120 Three St	auroad Av			Remarks				-	-
	9	g second b	***			Action		Date		Туре	
						Remarks					
			Lakeshore R to Lo	d from Beach Blvd wer Bay Rd		Action		Date		Туре	
	CSX Railroad					Remarks					
			Ladner Ave	Ontario St		Action		Date		Туре	
					P / P / P / P / P / P / P / P / P / P /	Remarks					
		entra i A ve			S. Beach Bive	Action		Date		Type	
FY	Source	Phase	Federal	Local	Total	Remarks					
		PE				Action		Date		Type	
		ENV				Remarks				_	
		ROW	4400.000	4400.000	4500.005	Action		Date		Type	
2022	TMA	CON	\$480,000	\$120,000	\$600,000	Remarks		5		-	
						Action		Date		Type	
						Remarks		Data		Т	
		alast Tatala	6400.000	6430.000	¢600.000	Action		Date		Type	
	Pr	oject Totals	\$480,000	\$120,000	\$600,000	Remarks					



County	Hancock County	Agency	Hancock County	
Improvement Type	Reconstruction		Route	Texas Flat Road
Project Termini	MS 603 to MS 607			
Project Description	Repair and level shoulders, installation of micro surfac	e treatment		

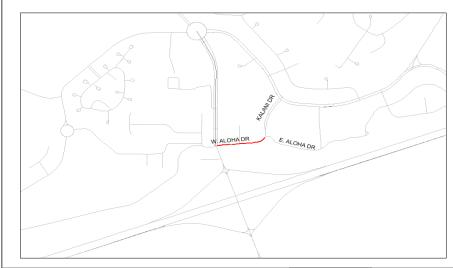


FY	Source	Phase	Federal	Local	Total
		PE			
		ENV			
		ROW			
2026	TMA	CON	\$1,840,567	\$460,141	\$2,300,708
	Pro	ject Totals	\$1,840,567	\$460,141	\$2,300,708

	Project Notes								
Action	Add to TIP	Date	8/4/2022	Туре	Amend				
Remarks	\$1,840,567	Date	0/ 4/ 2022	Турс	Amena				
Action	71,040,307	Date		Type					
Remarks		Date		1 9 P C					
Action		Date		Type					
Remarks				. , , , ,					
Action		Date		Type					
Remarks				71					
Action		Date		Туре					
Remarks									
Action		Date		Type					
Remarks			-		-				
Action		Date		Туре					
Remarks									
Action		Date		Туре					
Remarks									
Action		Date		Type					
Remarks									
Action		Date		Туре					
Remarks									



County	Hancock County	Agency	Diamondhead	
Improvement Type	Capacity		Route	West Aloha Drive
Project Termini	Gex Drive to Kalani Drive			
Project Description	Medians, curbing, pavement, sidewalks, pathways.			



FY	Source	Phase	Federal	Local	Total
		PE			
		ENV			
		ROW			
2026	TMA	CON	\$800,000	\$200,000	\$1,000,000
	Project Totals		\$800,000	\$200,000	\$1,000,000

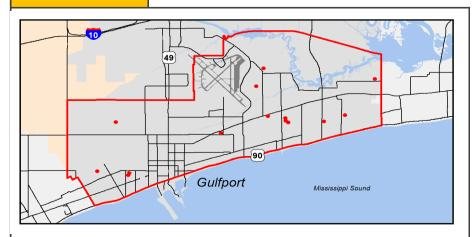
	Project Notes							
Action	Add to TIP	Date	8/4/2022	Туре	Amend			
Remarks	\$800,000							
Action		Date		Type				
Remarks								
Action		Date		Type				
Remarks								
Action		Date		Type				
Remarks								
Action		Date		Type				
Remarks				_				
Action		Date		Type				
Remarks								
Action		Date		Type				
Remarks								
Action		Date		Type				
Remarks								
Action		Date		Type				
Remarks								
Action		Date		Type				
Remarks								







Harrison	Agency	Gulfport			
Safety		Route	Various locations		
14 Gulfport Schools					
Update school zone signage, striping and other warning devices					
	Safety 14 Gulfport Schools	Safety 14 Gulfport Schools	Safety Route 14 Gulfport Schools		



FY	Source	Phase	Federal	Local	Total
2022	TMA	CON	\$252,333	\$0	\$252,333
Project Totals		\$252,333	\$0	\$252,333	

Project Notes								
Action	Add to TIP	Date	8/23/2018	Type	Amend			
Remarks	\$210,278 STBG							
Action	Cost increase	Date	8/12/2020	Туре	Mod			
Remarks	Add \$42,056 STBG - 20%							
Action	Move year	Date	6/8/2022	Type	Mod			
Remarks	Move project from 2020 to 2022							
Action		Date		Type				
Remarks								
Action		Date		Type				
Remarks								
Action		Date		Туре				
Remarks		_						
Action		Date		Type				
Remarks								
Action		Date		Туре				
Remarks								
Action		Date		Type				
Remarks								
Action		Date		Type				
Remarks								



County	Harrison	Agency	Biloxi			
Improvement Type	Safety		Route	Main Street		
Project Termini	CSX Crossing					
Project Description	Asphalt work to reduce steepness of rail crossing					



FY	Source	Phase	Federal	Local	Total
2022	Local	PE	\$0	\$70,000	\$70,000
2022	Local	ENV	\$0	\$0	\$0
2022	Local	ROW	\$0	\$0	\$0
2022	Local	Other	\$0	\$20,000	\$20,000
2022	TMA	CON	\$150,000	\$37,500	\$187,500
2021	TMA	RR - Dia	\$20,000	\$5,000	\$25,000
2022	HIP	CON	\$200,000	\$50,000	\$250,000
2022	2022 Safety CON		\$300,000	\$33,000	\$333,000
Project Totals			\$670,000	\$215,500	\$885,500

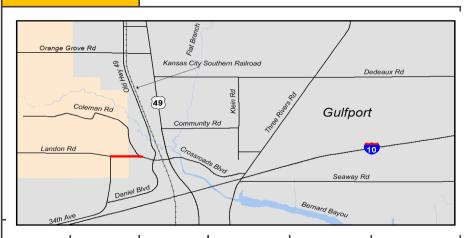
	Project Notes								
Action	Add to TIP	Date	8/23/2018	Type	Amend				
Remarks	\$150,000 STBG								
Action	Breakout RR Diagnostics	Date	10/20/2019	Type	Mod				
Remarks	20,000 federal RR - Redu	ce cons	truction from	150,000	0 to 130,000				
Action	Add \$20,000 TMA STBG	Date	3/16/2022	Type	Mod				
Remarks	less than 20% increase	,							
Action	Add \$200,000 HIP	Type	Amend						
Remarks									
Action	Add \$300,000	Date	3/17/2022	Type					
Remarks	MDOT Safety Funds (90/1	LO)							
Action	Add \$70,000 Local	Date	3/17/2022	Type	Amend				
Remarks	PE								
Action	Add \$20,000 Local	Date	3/17/2022	Type	Amend				
Remarks	Other								
Action		Date		Type					
Remarks									
Action		Date		Type					
Remarks									
Action		Date		Type					
Remarks			· · · ·		-				

FY2023-2026 Transportation Improvement Program (TIP)



County	Harrison	Agency	Harrison County	
Improvement Type	Capacity		Route	Landon Road
Project Termini	Coleman Road to 34th Avenue (.25 mile)			

Project Description Connect with Gulfport project to widen and add bike/ped facilities



FY	Source	Phase	Federal	Local	Total
		PE			
		ENV			
		ROW			
2026	TMA	CON	\$1,360,000	\$340,000	\$1,700,000
Project Totals			\$1,360,000	\$340,000	\$1,700,000

	Project Notes							
Action	Add to TIP	Date	8/23/2018	Туре	Amend			
Remarks	\$1,360,000 STBG							
Action		Date		Туре				
Remarks								
Action		Date		Туре				
Remarks								
Action		Date		Туре				
Remarks								
Action		Date		Туре				
Remarks								
Action		Date		Туре				
Remarks								
Action		Date		Туре				
Remarks								
Action		Date		Туре				
Remarks								
Action		Date		Туре				
Remarks								
Action		Date		Туре				
Remarks			•					

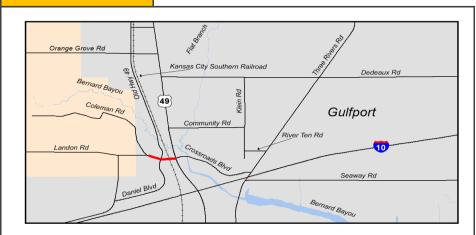
FY2023-2026 Transportation Improvement Program (TIP)



County	Harrison	Agency	City of Gulfport
Improvement Type	Capacity	Project Name	Landon Road
Duningt Townsini	Illum 40 to Colomon Bood (25 mile)		

Project Termini Hwy 49 to Coleman Road (.25 mile)

Project Description Widen Landon Road and add bike/ped facilities. Rail Road diagnostics work.

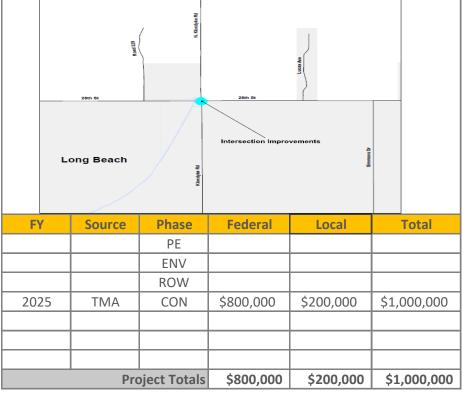


FY	Source	Phase	Federal	Local	Total
2020	STP-TMA	RR Dia	\$8,000	\$2,000	\$10,000
2022	STP-TMA	CON/RR	\$2,952,000	\$738,000	\$3,690,000
Project Totals			\$2,960,000	\$740,000	\$3,700,000

	Project N	lotes			
Action	Add to TIP	Date	6/25/2015	Туре	Amend
Remarks	\$1,000,000 STP				
Action	Add Funds	Date	8/25/2016	Туре	Amend
Remarks	Add \$1,208,133 STP				
Action	Change Year	Date	8/25/2016	Туре	Mod
Remarks	Advance Construction over FY19	8 FY2	0		
Action	Add Funds	Date	8/23/2018	Туре	Amend
Remarks	\$751,867 STBG				
Action	Breakout RR	Date	3/20/2019	Туре	Mod
Remarks	\$8,000 federal				
Action	Move from \$ from 2019 to 2020	Date	10/3/2019	Type	Mod
Remarks				-	
Action	Adjust phase description	Date	12/2/2020	Туре	Mod
Remarks					
Action	Move FY	Date	3/30/2022	Type	Mod
Remarks	Move from 2021 to 2022			-	
Action		Date		Туре	
Remarks					
Action		Date		Туре	
Remarks					



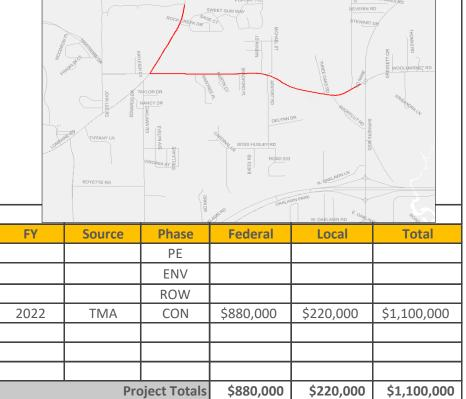
County	Harrison	Agency	Long Beach		
Improvement Type	Intersection		Route	28th Street	
Project Termini	28th Street - at Klondyke Road				
Project Description	Project is to improve the intersection of 28th Street ar additional turn lanes and the consideration of a round		Road. A determination o	of improvements to signalization,	



		Project Not	tes		
Action	Add to TIP	Date	8/1/2020	Туре	Amend
Remarks	\$800,000				
Action		Date		Type	
Remarks					
Action		Date		Туре	
Remarks					
Action		Date		Type	
Remarks					
Action		Date		Type	
Remarks					
Action		Date		Type	
Remarks					
Action		Date		Type	
Remarks					
Action		Date		Type	
Remarks					
Action		Date		Type	
Remarks				_	
Action		Date		Type	
Remarks					



County	Harrison	Agency	Biloxi		
Improvement Type	Bicycle/Pedestrian		Route	Woolmarket Road & Lorraine Road	
Project Termini	East to Shriners Blvd (1.3 mile) and North to Nature's Trail (.5 mile)				
Project Description	10' pathway one side of roadway				



		Proj	ect Notes		
Action	Add to TIP	Date	8/23/2018	Туре	Amend
Remarks	\$880,000	•	•	•	•
Action	Terminus change	Date	6/15/2021	Туре	Amend
Remarks	Extended terminus f	rom Airı	port Rd to Shr	iner's Blvd	-
Action		Date		Туре	
Remarks					
Action		Date		Type	
Remarks					
Action		Date		Туре	
Remarks					
Action		Date		Туре	
Remarks			•		•
Action		Date		Type	
Remarks					
Action		Date		Туре	
Remarks					
Action		Date		Туре	
Remarks					
Action		Date		Туре	
Remarks			·		



County	Harrison	Agency	Biloxi	
Improvement Type	Bridge		Route	Popps Ferry Road
Project Termini	.3 miles of bridge			
Project Description	Replace the existing Popps Ferry bridge			



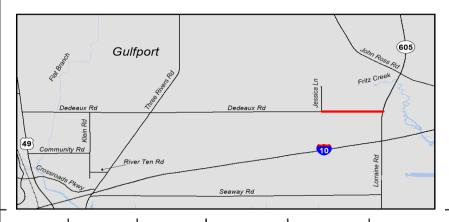
FY	Source	Phase	Federal	Local	Total
ILL	Earmark	PE			
ILL	Earmark	ENV	\$4,000,000	\$1,000,000	\$5,000,000
ILL		ROW			
ILL	Earmark	CON	\$8,000,000	\$2,000,000	\$10,000,000
Project Totals		\$12,000,000	\$3,000,000	\$15,000,000	

Project Notes						
Action	Add to TIP	Date	5/21/2009	Type	Amend	
Remarks	\$4,000,000 Earı	mark Funds	(Environmen	tal Phase)		
Action	Change year	Date	10/1/2012	Type	Mod	
Remarks	Move ENV from	FY12 to FY	13			
Action	Add Funds	Date	9/13/2013	Type	Amend	
Remarks	Add \$8,000,000	Earmark Fi	unds (Constru	iction Phase	2)	
Action	Review	Date	8/31/2017	Type	N/A	
Remarks	No CON yr assig	gned - MPO	illustrative Li	st		
Action		Date		Type		
Remarks						
Action		Date		Type		
Remarks			•		•	
Action		Date		Type		
Remarks						
Action		Date		Type		
Remarks						
Action		Date		Type		
Remarks						
Action		Date		Type		
Remarks				<u> </u>		





County	Harrison	Agency	Gulfport		
Improvement Type	Capacity		Route	Dedeaux Road Phase II	
Project Termini	Hwy 605 to Jessican Lane (.67 mile)				
Decirat Description	Midoning and adding hike/nod facilities				
Project Description	Widening and adding bike/ped facilities				



FY	Source	Phase	Federal	Local	Total
		PE			
		ENV			
		ROW			
ILL	TMA	CON	\$3,760,000	\$940,000	\$4,700,000
Project Totals			\$3,760,000	\$940,000	\$4,700,000

	Project Notes						
Action	Add to TIP	Date	8/23/2018	Туре	Amend		
Remarks	\$3,760,000 add	led to Illustr	ative List	-	-		
Action		Date		Туре			
Remarks							
Action		Date		Type			
Remarks							
Action		Date		Type			
Remarks							
Action		Date		Type			
Remarks							
Action		Date		Туре			
Remarks							
Action		Date		Type			
Remarks							
Action		Date		Туре			
Remarks							
Action		Date		Type			
Remarks							
Action		Date		Type			
Remarks							





County	Harrison	Agency	Gulfport			
Improvement Type	Capacity		Route	Airport Road		
Project Termini	Washington Ave to the existing 4 lane segment (.25 mile)					
Project Description	Widen Airport Road from 2 to 4 lanes and build round	about at Wa	shington Avenue			



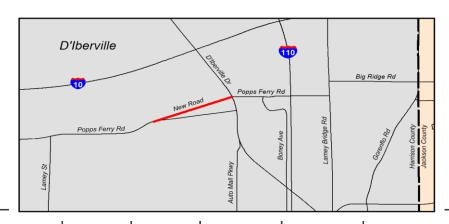
FY	Source	Phase	Federal	Local	Total
		PE			
		ENV			
		ROW			
ILL	TMA	CON	\$4,000,000	\$1,000,000	\$5,000,000
Project Totals			\$4,000,000	\$1,000,000	\$5,000,000

	Projec	t Notes			
Action	Add to TIP	Date	6/25/2015	Type	Amend
Remarks	\$550,000 STP				
Action	Change Year	Date	2/23/2017	Type	Mod
Remarks	Move CON year from FY17 & F	Y19			
Action	Change Year	Date	8/23/2018	Type	Mod
Remarks	Move project to the Illustraive	List			
Action	Reduce funding to \$147,085	Date	12/16/2019	Type	Mod
Remarks	Reduced to add to Courthouse	Road			
Action	Add funding	Date	8/4/2022	Type	Amend
Remarks	\$3,852,915 added to project				
Action		Date		Type	
Remarks					
Action		Date		Type	
Remarks					
Action		Date		Type	
Remarks					
Action		Date		Type	
Remarks					
Action		Date		Type	
Remarks					





County	Harrison	Agency	D'Iberville			
Improvement Type	New Construction		Route	Popps Ferry Road		
Project Termini	Belle Street to Galleria Parkway/D'Iberville Boulevard (.5 mile)					
Project Description	Reallignment of Popps Ferry Road to new roadway - construct new segment of multimodal roadway					



FY	Source	Phase	Federal	Local	Total
		PE			
		ENV			
		ROW			
2023	TMA	CON	\$500,000	\$125,000	\$625,000
2024	TMA	CON	\$2,438,780	\$609,695	\$3,048,475
Project Totals		\$2,938,780	\$734,695	\$3,673,475	

	Project Notes							
Action	Add to TIP	Date	8/25/2016	Туре	Amend			
Remarks	\$2,938,779 STP							
Action	Change Year	Date	2/23/2017	Туре	Mod			
Remarks	Advance constr	uction FY18	3 and FY19					
Action	Change Year	Date	8/31/2017	Туре	Mod			
Remarks	Remove advance	ce construct	tion, all funds	in FY20				
Action	Change Year	Date	8/23/2018	Туре	Mod			
Remarks	Move to illustra	ative List						
Action		Date		Туре				
Remarks								
Action		Date		Туре				
Remarks								
Action		Date		Туре				
Remarks								
Action		Date		Туре				
Remarks			-					
Action		Date		Туре				
Remarks								
Action		Date		Туре				
Remarks								





County	Harrison	Agency	Biloxi			
Improvement Type	New Construction		Route	Popps Ferry Road		
Project Termini	Pass Road South to Hwy 90 (.9 mile)					
	Extend Popps Ferry Road south across Pass Road to Hwy 90. Includes multi modal facilities, a new signal, a rail crossing, ROW purchases using earmark funds, and improvements to a small section of existing roadway south of the Pass Road intersection					



FY	Source	Phase	Federal	Local	Total
2018	Earmark	ROW	\$5,418,718	\$2,315,090	\$7,733,808
2023	TMA	CON	\$4,263,200	\$1,065,800	\$5,329,000
Illustrative	Requested	CON	\$2,100,000	\$0	\$2,100,000
	Project Totals			\$3,380,890	\$15,162,808

Project Notes								
Action	TIP Add	Date	11/29/2007	Туре	Amend			
Remarks	\$2,000,000 STP added to TIP							
Action	Change	Date	5/7/2011	Туре	Amend			
Remarks	Change termini from "Coliseum	to Pass F	Rd" to "Pass Rd to	o Hwy 9	0"			
Action	Add Funds	Date	5/7/2011	Туре	Amend			
Remarks	ENV-\$550,000/\$137,500, Design \$400,000/\$100,000, ROW \$4,560,000/\$1,140,000, Con \$890,000/\$4,406,000							
Action	Add Funds	Date	5/7/2011	Туре	Mod			
Remarks	\$163,200 Administrative Adjusti	ment						
Action	Update Funds	Date	8/25/2016	Туре	Mod			
Remarks	Update earmark: Balance of \$5,	844,596	moved to ROW p	hase	•			
Action	Year Change	Date	2/23/2017	Туре	Mod			
Remarks	Apply advance construction FY1	8/19						
Action	Year Change	Date	4/27/2017	Туре	Mod			
Remarks	Shift Adv. Constr. From FY18/19	to FY19,	/20	,				
Action	Add funds	Date	7/12/2021	Туре	Mod			
Remarks	Request increase funding to exis	sting pro	ject					
Action	Add funds	Date	8/4/2022	Туре	Amend			
Remarks	Add 2,100,000 STBG to \$2,163,2	200 STB	s to \$4,263,200					
		Date		Туре				





County	Harrison	Agency	Long Beach			
Improvement Type	Intersection		Route	Klondyke Road		
Project Termini	Commision Avenue Intersection					
Project Description	Intersection improvements including sidewalk connect	ivity and cro	ncewalke			



FY	Source	Phase	Federal	Local	Total
2021	Local	PE	\$0	\$166,621	\$166,621
2022	TMA	CON	\$760,000	\$190,000	\$950,000
2022	Local	ROW	\$0	\$75,000	\$75,000
2022	Local	Other	\$0	\$25,000	\$25,000
Project Totals			\$760,000	\$456,621	\$1,216,621

	Project	Notes			
Action	Add to TIP	Date	8/23/2018	Туре	Amend
Remarks	\$760,000 STBG	•	7	•	-
Action		Date	2/1/2022	Type	MOD
Remarks	Modification for PE and RO	W for s	pecial match (credit	
Action		Date		Type	
Remarks					
Action		Date		Type	
Remarks					
Action		Date		Type	
Remarks					
Action		Date		Type	
Remarks					
Action		Date		Type	
Remarks					
Action		Date		Type	
Remarks					
Action		Date		Туре	
Remarks					
Action		Date		Type	
Remarks					





County	Harrison	Agency	Gulfport	Length	2 miles		
Improvement Type	New Construction	Route	Interconnecting Gulfport				
Project Termini	Daniel Boulevard to Airport Road						
Project Description	The project will add approximately 0.8 miles of 4-lane boulevard roa lighting, storm drain improvements, multimodal paths, signals, raise improvements. This project will provide an interconnected transports	d median, rou	ndabouts, and other stre	et	,		



FY	Source	Phase	Federal	Local	Total
2020	BUILD	PE	\$996,816	\$249,205	\$1,246,021
2021	BUILD	PE	\$1,155,460	\$288,865	\$1,444,325
2022	BUILD	CON	\$18,307,724	\$19,001,930	\$37,309,654
	Pro	oject Totals	\$20,460,000	\$19,540,000	\$40,000,000

Project Notes								
Action	Add to TIP	Add to TIP Date 12/5/2019 Type Amend						
Remarks	BUILD Grant	Award \$20,	460,000					
Action	Adjust page	Date	3/16/2020	Туре	Mod			
Remarks	ROW is to be	acquired b	y the city and	used as Spe	ecial			
	Match Credi	t for CON						
	Seprated into	Seprated into phases						
Action	Add funds	Date	5/28/2021	Туре	Amend			
Remarks	Add \$7,780,000 in local funds & seprate 2021 phases							
Action		Date		Туре				
Remarks								
Action		Date		Туре				
Remarks								
Action		Date		Туре				
Remarks								
Action		Date		Туре				
Remarks								
Action		Date		Туре				
Remarks								



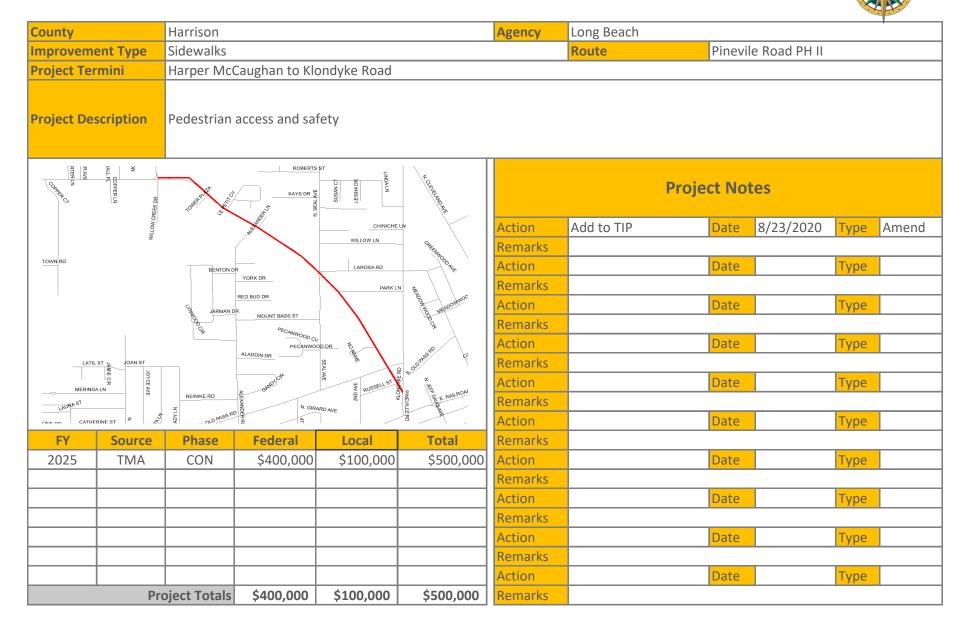


County	Harrison	Agency	Pass Christian	
Improvement Type	Sidewalks		Route	North Street
Project Termini	High School to Pass Estates			
Project Description	Sidewalks providing safe access for students to school			
	· · · ·			



FY	Source	Phase	Federal	Local	Total
2022	TMA	CON	\$452,800	\$113,200	\$566,000
	Pro	oject Totals	\$452,800	\$113,200	\$566,000

	Project Notes							
Action	Add to TIP	Date	6/25/2015	Туре	Amend			
Remarks				71				
Action	Move FY	Date	3/30/2022	Туре	Mod			
Remarks	Move from 2021 to 20)22	-		•			
Action		Date		Туре				
Remarks								
Action		Date		Туре				
Remarks								
Action		Date		Type				
Remarks				_				
Action		Date		Туре				
Remarks								
Action		Date		Туре				
Remarks								
Action		Date		Туре				
Remarks								
Action		Date		Type				
Remarks								
Action		Date		Type				
Remarks								





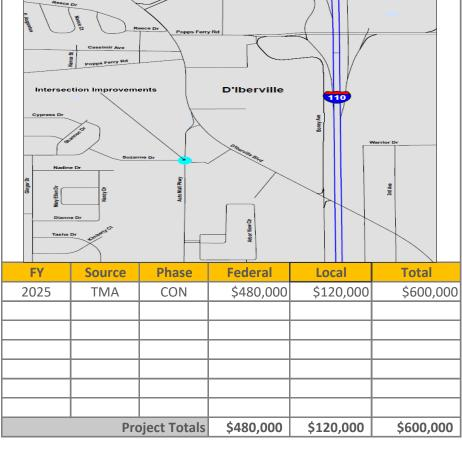
County	Harrison		Agency	D' Iberville		
mprovement Type	Intersection			Route	Brodie Road	
roject Termini	Brodie Road – at Automall Parkway					
roject Description	Project will improve traffic flow at the Brooflow	die Road/A	utomall Par	kway intersection v	vith a roundabout. Project	Purpose: Traffic
Project Notes						
Tasha Dr suppost C	Ode Jan	· •	Action	Add to TIP	Date 8/1/2020	Type Amend
Ginger Dr		*	Remarks	\$432,000		
Magnolia PI	D'Iberville		Action		Date	Туре
	Auto N Grand Sad An		Remarks		Data	T
Brodie Rd	Continue of		Action Remarks		Date	Type
		Doris Dano Ave	Action		Date	Type
Intersection Improve	ements Talley St	Doris	Remarks		Date	Туре
	l'a l'an la		Action		Date	Туре
	E/ a/ \ \ \ B					

2026	TMA	6001			
2020		CON	\$432,000	\$108,000	\$540,000
	Pro	ject Totals	\$432,000	\$108,000	\$540,000

Action	Add to TIP	Date	8/1/2020	Туре	Amend
Remarks	\$432,000	-	•		
Action		Date		Туре	
Remarks					
Action		Date		Type	
Remarks		-			
Action		Date		Туре	
Remarks					
Action		Date		Туре	
Remarks					
Action		Date		Туре	
Remarks				_	
Action		Date		Type	
Remarks					
Action		Date		Type	
Remarks				_	
Action		Date		Туре	
Remarks					
Action		Date		Type	
Remarks					



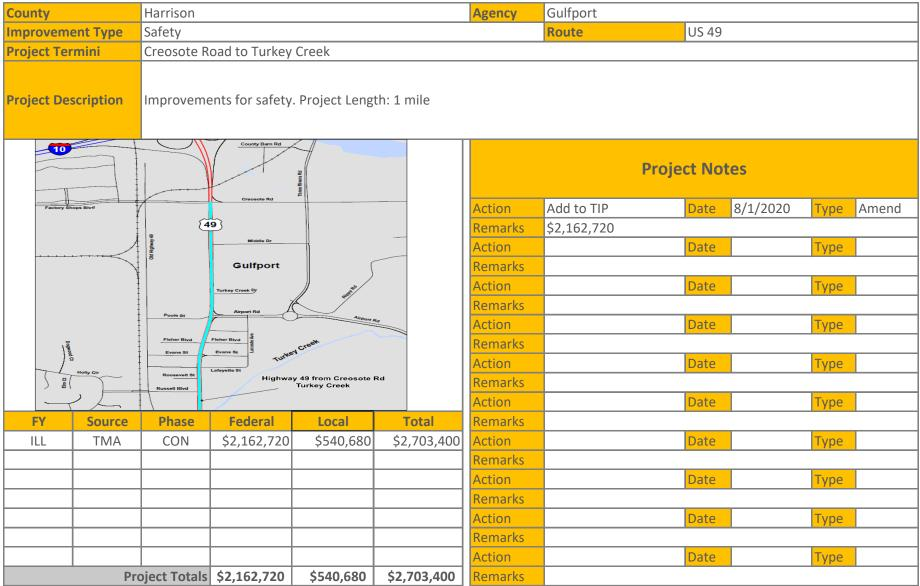
County	Harrison	Agency	Diberville	
Improvement Type	Intersection		Route	Suzanne Drive
Project Termini	Suzanne Drive – at Automall Parkway			
Project Description	Project will realign intersection from its current offset Project Purpose: Traffic flow	condition al	lowing east and	west bound traffic to flow concurrently.



	Project Notes							
Action	Add to TIP	Date	8/1/2020	Туре	Amend			
Remarks	\$480,000							
Action		Date		Type				
Remarks								
Action		Date		Type				
Remarks								
Action		Date		Type				
Remarks								
Action		Date		Type				
Remarks								
Action		Date		Type				
Remarks								
Action		Date		Type				
Remarks								
Action		Date		Type				
Remarks								
Action		Date		Type				
Remarks								
Action		Date		Type				
Remarks								











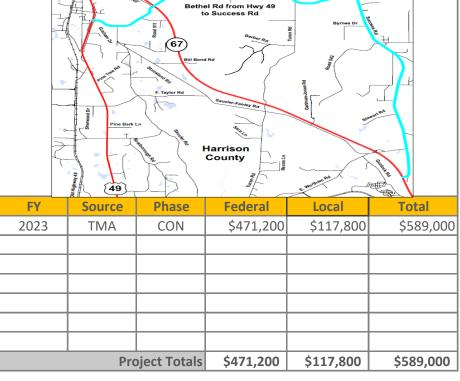
County		Harrison				Agency	Long Beach				
Improvemen	nt Type	Sidewalks					Route	Pineville	e Road PH II	I	
Project Term	nini	Seal Avenu	e to Railroad S	itreet							
Project Desci	ription	Continuation.71 mile	on of previous	projects on P	ineville Road to	connect to	sidewalks on Jeff D	avis Avenue.		Project	: Length:
Page 1	W Seel Ave	Oakmont PI Chin Willow Ln	liche Ln	Aller Rd	Comments to		Р	roject Not	es		
		S us Larosa F	Rd	10		Action	Add to TIP	Date	8/1/2020	Туре	Amend
Long E	Beach	Park Ln		worm ood he let Command he		Remarks	\$600,000			·	
		Side	walk	1		Action		Date		Туре	
Mount Bass S	St		Weadow Mood	A BE		Remarks					
Pecany	Mici	heal Ct	2	Come St		Action		Date		Туре	
Pandy Cir	Ave		E Out Pas	- Cam		Remarks					
	*	W. Old Pass Russ	on st		Railroad St	Action		Date		Туре	
	T	2nd St	la marine	E. 198 98	Butter	Remarks					
Russall	Orand Aw	Railroad St		E. 2nd 51		Action		Date		Туре	
Kohler St	4th Awe	Railroad CSX Rail	e St - §	E. 314 SI		Remarks					
3th Ave	W. 1st St	S Garage	W. 3rd S	EM		Action		Date		Туре	
FY	Source	Phase	Federal	Local	Total	Remarks				_	
ILL	TMA	CON	\$600,000	\$150,000	\$750,000	Action		Date		Type	
						Remarks		<u> </u>		-	
						Action		Date		Type	
						Remarks		Data		T	
	D	is at Tatala	¢600,000	Ć150.000	6750,000	Action		Date		Type	
	Pro	oject Totals	\$600,000	\$150,000	\$750,000	Remarks					





County	Harrison	Agency	Harrison						
Improvement Type	Maintenance	Route Bethel Road/Success Road							
Project Termini	Bethel Road – US 49 to Success Road /Success Road – Bethel Road to Hwy 67								

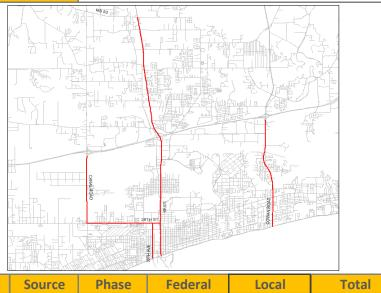
Project Description Chip seal, fog seal, base and edge repairs, shoulder material, striping and pavement signs. Project Length: 9.5 miles



Project Notes										
Action	Add to TIP	Date	8/1/2020	Туре	Amend					
Remarks	\$471,200									
Action		Date		Type						
Remarks			,							
Action		Date		Туре						
Remarks										
Action		Date		Type						
Remarks										
Action		Date		Type						
Remarks										
Action		Date		Type						
Remarks										
Action		Date		Type						
Remarks										
Action		Date		Type						
Remarks										
Action		Date		Type						
Remarks										
Action		Date		Type						
Remarks										



County	Harrison Agency	Agency Gulf Regional Planning Com					
Improvement Type	Traffic Flow	Route	Port of Gulfport				
Project Termini	Port of Gulfport – US 49, Canal Road & Hwy 605						
Project Description	Signal timing plans and intelligent signage to improve efficient ac	ccess to the Port.					

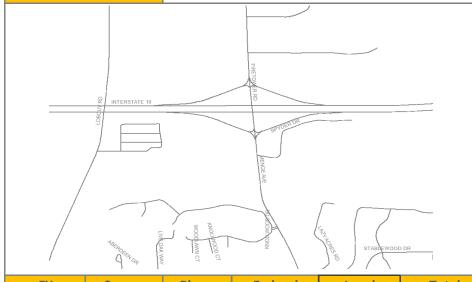


FY	Source	Phase	Federal	Local	Total
2022	TMA	Study	\$200,000	\$50,000	\$250,000
	Pro	oject Totals	\$200,000	\$50,000	\$250,000

		Proje	ct Not	es		
	Action	Add to TIP	Date	8/1/2020	Туре	Amend
	Remarks					
	Action	Move FY	Date	3/30/2022	Туре	Mod
	Remarks	Move from 2021 to 202	22			
	Action	LPA change	Date	3/30/2022	Туре	Mod
	Remarks	LPA for this project cha	inged fr	om the Port t	o GRPC	
	Action		Date		Туре	
	Remarks		-			
	Action		Date		Туре	
	Remarks					
	Action		Date		Туре	
	Remarks					
	Action		Date		Туре	
	Remarks					
	Action		Date		Type	
	Remarks					
	Action		Date		Type	
	Remarks					
	Action		Date		Туре	
1	Remarks					



Project Termini Menge Av	e improvements enue/Firetower Road	Re	l-	10
	enue/Firetower Road			
Project Description Widon th				
widen the	overpass and add lanes to the ramps.			



FY	Source	Phase	Federal	Local	Total
Illustrative	Requested	CON	\$10,000,000	\$0	\$10,000,000
	Pro	ject Totals	\$10,000,000	\$0	\$10,000,000

		Pro	oject N	lotes		
	Action	Add to TIP	Date	7/12/2021	Туре	Mod
	Remarks	New project				
	Action		Date		Туре	
	Remarks			•		
	Action		Date		Туре	
	Remarks					
	Action		Date		Type	
	Remarks					
	Action		Date		Туре	
	Remarks					
	Action		Date		Type	
	Remarks					
)	Action		Date		Type	
	Remarks					
	Action		Date		Type	
	Remarks					
	Action		Date		Туре	
	Remarks					
	Action		Date		Туре	
	Remarks					



County		Harrison				Agency	Biloxi				1
mproveme	nt Type	Intersection	n				Route	Pass R	oad		
Project Tern		at Rodenbเ	ırg Avenue								
Project Desc	cription	Upgrade in	tersection, add	mast arms							
1 E	77		RODENBERG AVE				Р	roject N	lotes		
7	XIt		3 AVE		1	Action	Add to TIP	Date	10/31/2021	Type	Amend
PASS RD	•				/ I	Remarks	New project - :	5504,560	_		
	·					Action		Date		Туре	
		€		BERVILLE DR		Remarks					-
		VETERANS AV		LE OR		Action		Date		Туре	
		S AVE				Remarks					
		3		.		Action		Date		Type	
		^{>}		44	+	Remarks					
		_		0		Action		Date		Type	
-8	4		1			Remarks					
	-					Action		Date		Type	
FY	Source	Phase	Federal	Local	Total	Remarks					
2023	HIP	CON	\$504,560	\$126,140	\$630,700	Action		Date		Type	
						Remarks		-		_	
						Action		Date		Type	
						Remarks				_	
						Action		Date		Type	
						Remarks		5		-	
			4======	4.00	4.000.000	Action		Date		Type	
	Pr	oject Totals	\$504,560	\$126,140	\$630,700	Remarks					

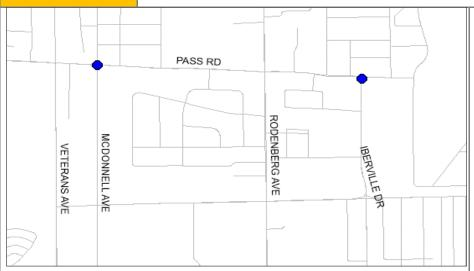
Mississippi Gulf Coast Metropolitan Planning Organization FY2023-2026 Transportation Improvement Program (TIP)



County		Harrison				Agency	Long Beach				
mprove	ment Type	New cons	truction				Route	Beatli	ne Parkway		
Project T	ermini	US 90 to J	ohnson Road						-		
Project D	Description	The projec	ct will connect US	90 to Beatlin	e Road by cons	tructing a fiv	e-lane roadway	with multi	use pathway.		
								Project l	Notes		
			Termini 07/32/21 End of Phase 1			Action	Add to TIP	Date	2/24/2022	Туре	Amend
			Johnson Road Termini 11/09/21			Remarks			•		
		0	Bridge over Canal			Action		Date		Type	
		•	Termini 11/02/21			Remarks			_	_	_
		CSX Cree	and Road Street			Action		Date		Type	
						Remarks		Data		-	
			200d Street			Action Remarks	_	Date		Type	
			Walmart Day Property Con Walmart Day 1979			Action		Date		Туре	
			¥ 3			Remarks		Date		ТУРС	
FY	Source	Phase	Federal	Local	Total	Action		Date		Type	
2022	RAISE	PE	\$2,000,808	\$500,202	\$2,501,010	Remarks					•
2023	RAISE	ROW	\$1,320,000	\$330,000	\$1,650,000	Action		Date		Туре	
2023	RAISE	Railroad	\$1,012,000	\$253,000	\$1,265,000	Remarks					
2023	RAISE	CON	\$12,475,632	\$3,118,908	\$15,594,540	Action		Date		Type	
						Remarks					
						Action		Date		Type	
			4		4	Remarks					_
	Pro	ject Totals	\$16,808,440	\$4,202,110	\$21,010,550	Action		Date		Type	
						Remarks					



County	Harrison County	Agency	Biloxi					
Improvement Type	Intersection		Route	Pass Road				
Project Termini	Iberville Drive							
Project Description	iption Project replaces old hanging traffic signals with new storm resistant mast arm traffic signals. Includes new pedesrian crossings.							

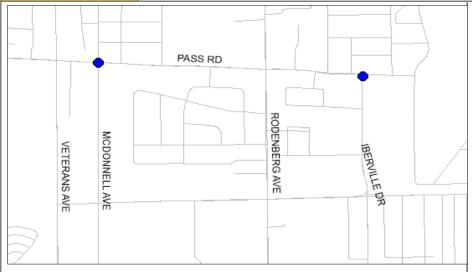


FY	Source	Phase	Federal	Local	Total
		PE	\$0	\$30,500	\$30,500
		ENV			
		ROW	\$0	\$20,000	\$20,000
2026	HIP	CON	\$430,560	\$107,640	\$538,200
	Pro	oject Totals	\$430,560	\$158,140	\$588,700

	Project Notes						
Action	Add to TIP	Date	8/4/2022	Туре	Amend		
Remarks	\$430,560						
Action		Date		Type			
Remarks							
Action		Date		Type			
Remarks							
Action		Date		Type			
Remarks							
Action		Date		Type			
Remarks							
Action		Date		Type			
Remarks							
Action		Date		Type			
Remarks							
Action		Date		Type			
Remarks							
Action		Date		Туре			
Remarks							
Action		Date		Туре			
Remarks							



County	Harrison County	Agency	Biloxi	
Improvement Type	Intersection		Route	Pass Road
Project Termini	McDonnell Avenue			
Project Description	Project replaces old hanging traffic signals with new sto	orm resistant	mast arm traffic signa	ls. Includes new pedesrian crossings.
				-

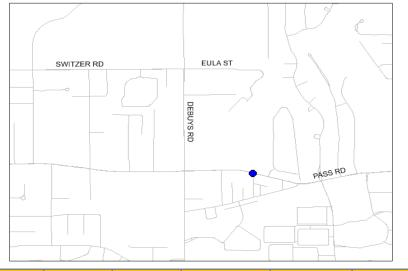


FY	Source	Phase	Federal	Local	Total
		PE	\$0	\$33,300	\$33,300
		ENV			
		ROW	\$0	\$40,000	\$40,000
2026	TMA	CON	\$488,720	\$122,180	\$610,900
	Pro	ject Totals	\$488,720	\$195,480	\$684,200

	Project Notes							
Action	Add to TIP	Date	8/4/2022	Type	Amend			
Remarks	\$488,720							
Action		Date		Type				
Remarks								
Action		Date		Туре				
Remarks								
Action		Date		Type				
Remarks		-						
Action		Date		Туре				
Remarks								
Action		Date		Type				
Remarks								
Action		Date		Type				
Remarks								
Action		Date		Type				
Remarks								
Action		Date		Type				
Remarks								
Action		Date		Туре				
Remarks								



County	Harrison County	Agency	Biloxi			
Improvement Type	Intersection		Route	Pass Road		
Project Termini	MGCCC Entrance					
Project Description	Project provides traffic control signal for the new MGCCC main entrance including storm resistant mast arms.					

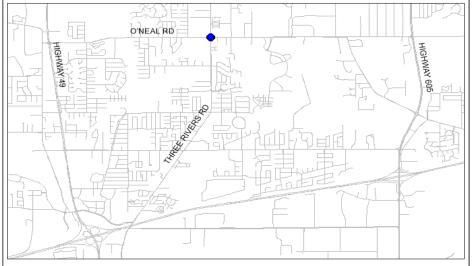


FY	Source	Phase	Federal	Local	Total
		PE			
		ENV			
		ROW			
ILL	TMA	CON	\$480,000	\$120,000	\$600,000
	Pro	ject Totals	\$480,000	\$120,000	\$600,000

		Project No	tes		
Action	Add to TIP	Date	8/4/2022	Туре	Amend
Remarks	\$480,000				
Action		Date		Type	
Remarks					
Action		Date		Type	
Remarks					
Action		Date		Type	
Remarks					
Action		Date		Type	
Remarks					
Action		Date		Type	
Remarks					
Action		Date		Type	
Remarks					
Action		Date		Type	
Remarks					
Action		Date		Type	
Remarks					
Action		Date		Type	
Remarks					



County	Harrison	Agency	Gulfport	
Improvement Type	Intersection		Route	Oneal Road
Project Termini	Three Rivers Road			
Project Description	Improvements include dedicated left and right turn land traffic signals with liminaries and Glance monitoring sys		and southbound lanes a	along Three Rivers Road and mast arm

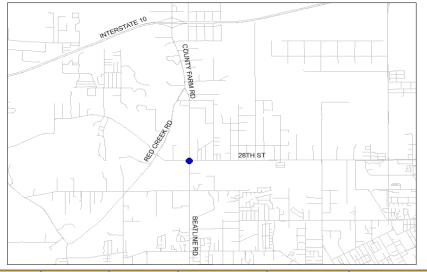


FY	Source	Phase	Federal	Local	Total
		PE			
		ENV			
		ROW			
ILL	TMA	CON	\$440,000	\$110,000	\$550,000
	Pro	oject Totals	\$440,000	\$110,000	\$550,000

	Pro	ject No	tes		
Action	Add to TIP	Date	8/4/2022	Туре	Amend
Remarks	\$440,000				
Action		Date		Туре	
Remarks					
Action		Date		Туре	
Remarks					
Action		Date		Type	
Remarks					
Action		Date		Туре	
Remarks					
Action		Date		Туре	
Remarks					
Action		Date		Туре	
Remarks					
Action		Date		Type	
Remarks					
Action		Date		Туре	
Remarks					
Action		Date		Туре	
Remarks					



County	Harrison County	Agency	Long Beach			
Improvement Type	Intersection		Route	Beatline Road		
Project Termini	28th Street					
Project Description	The addition of turning lanes, striping and a flashing beacon are proposed for this intersection					

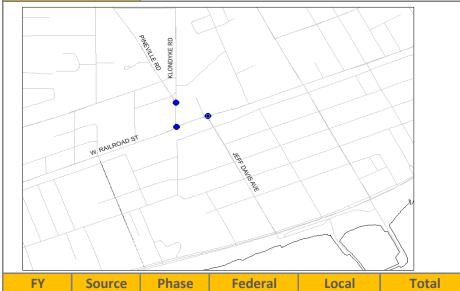


FY	Source	Phase	Federal	Local	Total
		PE			
		ENV			
		ROW			
ILL	TMA	CON	\$287,750	\$75,750	\$363,650
	Pro	ject Totals	\$287,750	\$75,750	\$363,650

	Proje	ect No	tes		
Action	Add to TIP	Date	8/4/2022	Туре	Amend
Remarks	\$287,750				
Action		Date		Туре	
Remarks					
Action		Date		Туре	
Remarks					
Action		Date		Type	
Remarks					
Action		Date		Type	
Remarks					
Action		Date		Туре	
Remarks					
Action		Date		Type	
Remarks					
Action		Date		Type	
Remarks					
Action		Date		Type	
Remarks					
Action		Date		Type	
Remarks					



County	Harrison County	Agency	Long Beach	
Improvement Type	Intersection		Route	Downtown Intersections
Project Termini	Klondyke Road @ Pineville Road, West Railroad Street (@ Jeff Davis,	West Railroad Street@	Klondyke Road
Project Description	The addition of signalization at Klondyke Road and Pine Street and West Railroad Street and Jeff Davis Avenue.	ville Roads, a	addition of roundabout	s at Klondyke Road and West Railroad

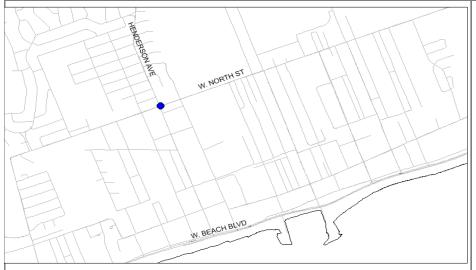


FY	Source	Phase	Federal	Local	Total
		PE			
		ENV			
		ROW			
ILL	TMA	CON	\$542,800	\$135,700	\$678,500
	Pro	ject Totals	\$542,800	\$135,700	\$678,500

	Proj	ect No	tes		
Action	Add to TIP	Date	8/4/2022	Type	Amend
Remarks	\$542,800				
Action		Date		Type	
Remarks		-			
Action		Date		Type	
Remarks					
Action		Date		Type	
Remarks					
Action		Date		Type	
Remarks					
Action		Date		Type	
Remarks					
Action		Date		Type	
Remarks					
Action		Date		Type	
Remarks					
Action		Date		Туре	
Remarks					
Action		Date		Туре	
Remarks					



County	Harrison County	Agency	Pass Christian	
Improvement Type	Intersection		Route	North Street
Project Termini	Henderson Avenue			
Project Description	This project adds signalization, turn lanes, striping and բ	edestrian cr	ossings to provide mo	re efficient and safer travel in the area.



F	Υ	Source	Phase	Federal	Local	Total
			PE			
			ENV			
			ROW			
IL	L	TMA	CON	\$487,264	\$121,816	\$609,080
		Pro	ject Totals	\$487,264	\$121,816	\$609,080

	Proje	ect No	tes		
Action	Add to TIP	Date	8/4/2022	Туре	Amend
Remarks	\$487,264				
Action		Date		Туре	
Remarks					
Action		Date		Type	
Remarks					
Action		Date		Type	
Remarks					
Action		Date		Type	
Remarks					
Action		Date		Type	
Remarks					
Action		Date		Type	
Remarks					
Action		Date		Type	
Remarks					
Action		Date		Type	
Remarks					
Action		Date		Туре	
Remarks					

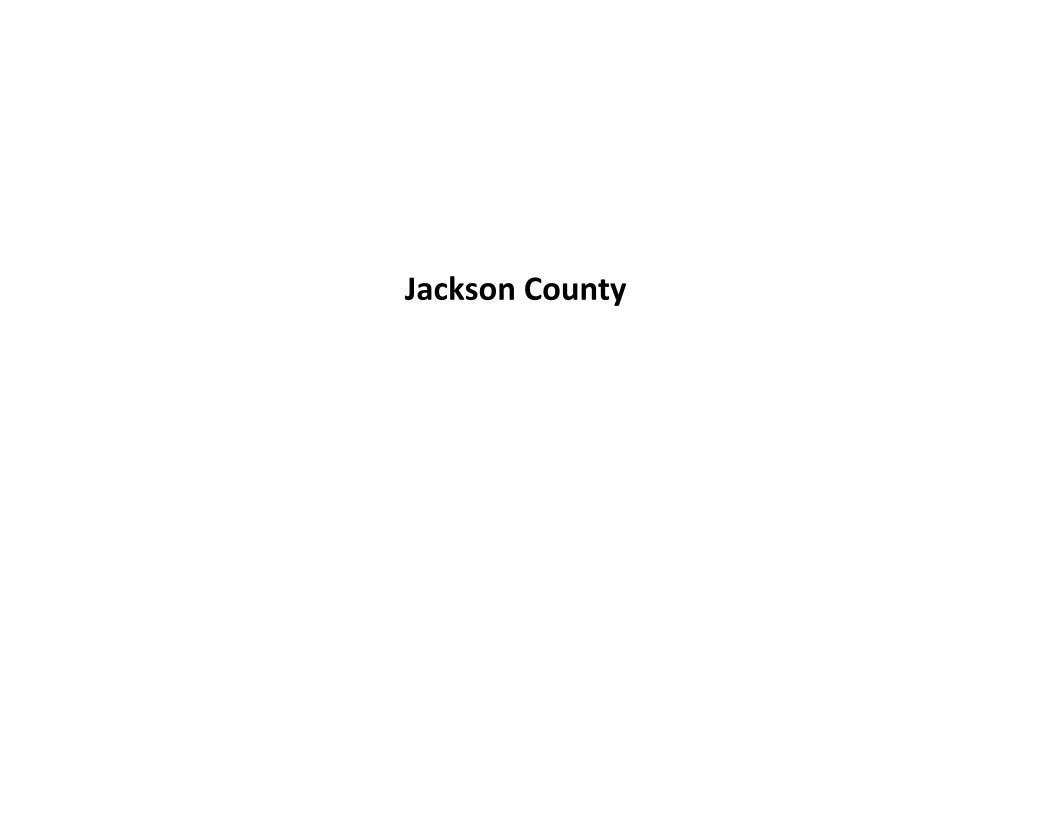


Harrison	Agency	Gulfport			
Capacity		Route	Washington Avenue		
Airport Road to South Vista Drive					
Improvements include the extension of the Hewes Avenue boulevard section along Washington Avenue, street lighting, and					
minimal drainage improvements. This project in conjunction with the current Airport Road project will provide a 4-lane road					
system connecting the Airport, Air National Guard, and commuters to Highway 49, Interstate 10, and commercial development					
north of Interstate 10 via the BUILD Grant project.					
	Capacity Airport Road to South Vista Drive Improvements include the extension of the Hewes Aver minimal drainage improvements. This project in conjun system connecting the Airport, Air National Guard, and	Capacity Airport Road to South Vista Drive Improvements include the extension of the Hewes Avenue bouleval minimal drainage improvements. This project in conjunction with the system connecting the Airport, Air National Guard, and commuters	Capacity Airport Road to South Vista Drive Improvements include the extension of the Hewes Avenue boulevard section along W minimal drainage improvements. This project in conjunction with the current Airport system connecting the Airport, Air National Guard, and commuters to Highway 49, In		



FY	Source	Phase	Federal	Local	Total
		PE			
		ENV			
		ROW			
ILL	TMA	CON	\$2,800,000	\$700,000	\$3,500,000
	Pro	ject Totals	\$2,800,000	\$700,000	\$3,500,000

	Р	roject No	tes		
Action	Add to TIP	Date	8/4/2022	Туре	Amend
Remarks	\$2,800,000				
Action		Date		Туре	
Remarks					
Action		Date		Туре	
Remarks					
Action		Date		Туре	
Remarks		·	•		
Action		Date		Туре	
Remarks					
Action		Date		Туре	
Remarks		·			
Action		Date		Туре	
Remarks					
Action		Date		Туре	
Remarks		·			
Action		Date		Туре	
Remarks					
Action		Date		Туре	
Remarks					



Mississippi Gulf Coast Metropolitan Planning Organization FY2023-2026 Transportation Improvement Program (TIP)



County	Jackson	Agency	Moss Point	
Improvement Type	Access		Route	I-10 Frontage
Project Termini	MS 613 and MS 63			
Project Description	I-10 Interstate Commerce District			



FY	Source	Phase	Federal	Match	Total
Illustrative	Requested	CON	\$4,500,000	\$0	\$4,500,000
Project Totals		\$4,500,000	\$0	\$4,500,000	

	Project Notes									
	Action	Add to TIP	Date	7/12/2021	Туре	Mod				
	Remarks	New project		-						
	Action		Date		Type					
	Remarks									
	Action		Date		Type					
	Remarks									
	Action		Date		Type					
	Remarks									
	Action		Date		Type					
	Remarks									
	Action		Date		Type					
	Remarks									
2	Action		Date		Type					
	Remarks									
	Action		Date		Type					
	Remarks									
	Action		Date		Type					
	Remarks									
	Action		Date		Type					
	Remarks									

Mississippi Gulf Coast Metropolitan Planning Organization FY2023-2026 Transportation Improvement Program (TIP)



County		Jackson				Agency	Jackson County			
Improvem	ent Type	New Roa	d				Route	I-10 Conne	cter - Cook Road	
Project Ter	rmini	Tucker R	oad to Daisy Ve	stry Road						
Project De	scription	New cori	ridor along aligr	ning with Cook	: Road					
TUPELO LY PRIVER BLUFF	RO JOHNSON STRL RO	CARROLL RE	NA 960	a contraction	S SUBLIFICANT !			Project Notes		
FOX RUN CV	Me Monedie no	PEAPATCHR	RIDGEV	HW CV	DENEEN RD	Action	Add to TIP	Date 8/1	L/2020 Type	Amend
JAMES OR	Ovrib Higher Ovrib Higher		and the second	PARK RIDGE RD		Remarks	Local funds - Ş	8,279,616 and fede		1,289
FERRIT CV	BROGE RO		MANAGE ST	e cr	\	Action		Date	Туре	
	ROAD 113	LN O	WAGOWHEEL ST AMARILLO ST ALAN 3T		Wycub Ro	Remarks				
Sulfandano	MALLETTRD	Z ABILENE ST	PRAIRIE DT COO	IK ROD	A GREE RES	Action		Date	Type	
	CINEMA DR	ret	LYDA STEEN DR RIDGEOR	EST CIR	S MATERIAL TO S	Remarks				
	ST S	Manual Ma	LEXINGTON DR FREEMON	TDR	CULLINS ST OF	Action		Date	Туре	
uson a	MARTHUR AND HIGHLAND AND AND AND AND AND AND AND AND AND	MAYE NO.	R BIG RIO	GE RD	note and	Remarks				
LIPROVY DES	WRENCE AVE CHATHAM RD	DR MAN PRILET	BELMONT DE BRANDON DR		Gum P Birchwood	Action		Date	Type	
	INCHMAN (RD		2 6	,	- NM NM	Remarks				
Fiscal Yr	Source	Phase	Federal	Match	Total	Action		Date	Type	
2021	Earmark	CON	\$654,289	\$163,572	\$817,861	Remarks		5.1.		
2021	Local	CON		\$8,279,616	\$8,279,616	Action		Date	Type	
						Remarks Action		Date	Turco	
						Remarks		Date	Туре	
						Action		Date	Type	
						Remarks		Date	Туре	
	Proie	ect Totals	\$654,289	\$8,443,188	\$9,097,477	Action		Date	Type	
			Ţ : .,_ 0 5	+-,,=30	, ,,,,,,,,	Remarks			. 7,50	

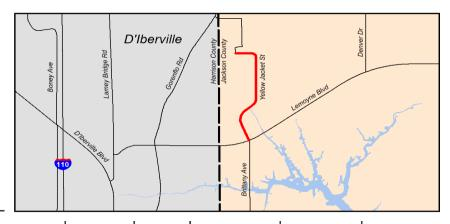
FY2023-2026 Transportation Improvement Program (TIP)



County	Jackson	Agency	Jackson County		
Improvement Type	Bike/Ped		Route	Yellow Jacket Street	
Project Termini	Lemoyne Boulevard to St Martin North Elemetary School (.4 mile)				

Project Description

Construct a new sidewalk from Lemoyne Blvd intersection and ballfields up to the elementary school



Fiscal Yr	Source	Phase	Federal	Match	Total
2019	TAP	CON	\$192,000	\$48,000	\$240,000
Project Totals		\$192,000	\$48,000	\$240,000	

	Project Notes								
Action	Add to TIP	Date	8/25/2016	Туре	Amend				
Remarks	\$160,000 TAP								
Action	Change Year	Date	2/23/2017	Type	Mod				
Remarks	Move from FY20 to FY18								
Action	Change Year	Date	4/26/2018	Type	Mod				
Remarks	Move from FY18 to FY19								
Action	Funding Increase	Date	5/1/2019	Type	Mod				
Remarks	20% increase								
Action		Date		Type					
Remarks									
Action		Date		Type					
Remarks									
Action		Date		Type					
Remarks									
Action		Date		Type					
Remarks									
Action		Date		Type					
Remarks			·						
Action		Date		Type					
Remarks									





County	Jackson	Agency	Jackson County		
Improvement Type	Intersection		Route	Hwy 609	
Project Termini	Hwy 609 and Old Fort Bayou Road				
Project Description	Intersection reallignment to alleviate congestion and	improve safe	ty. Project include	es median, striping, turning lanes, pedestrian	
Project Description	crossing and signalization.				

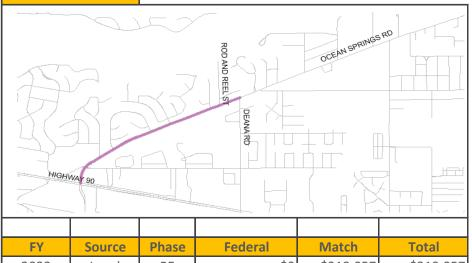


FY	Source	Phase	Federal	Match	Total
2026	TMA	CON	\$1,493,640	\$373,410	\$1,867,050
2026	HIP	CON	\$750,000	\$187,500	\$937,500
	Pro	ject Totals	\$2,243,640	\$560,910	\$2,804,550

	Project Notes								
Action	Add to TIP	Date	8/25/2016	Туре	Amend				
Remarks	\$1,493,640 STP								
Action	Change Year	Date	9/25/2014	Туре	Mod				
Remarks	Move from FY17 to FY18								
Action	Change Year	Date	12/10/2015	Туре	Mod				
Remarks	Move from FY18 to FY19								
Action	Change Year	Date	2/23/2017	Туре	Mod				
Remarks	Move from FY19 to FY20								
Action	Change Year	Date	10/3/2019	Туре	Mod				
Remarks	Move from FY20 to FY21								
Action	Add HIP funding	Date	10/31/2021	Туре	Amend				
Remarks	Add \$750,000 HIP funds		•						
Action		Date		Туре					
Remarks									
Action		Date		Туре					
Remarks									
Action		Date		Туре					
Remarks									
Action		Date		Туре					
Remarks									



County	Jackson	Agency	Ocean Springs	
Improvement Type	Reconstruction and Intersection		Route	Ocean Springs Road
Project Termini	Hwy 90 to Deana Road			
Project Description	Reconstruction to include medians, turning bays and bi Groveland Road intersection serving as an entry point in			·



FY	Source	Phase	Federal	Match	Total	
2022	Local	PE	\$0	\$219,057	\$219,057	
		ROW	\$0	\$0	\$0	
2025	TMA	CON	\$3,390,830	\$847,707	\$4,238,537	
2025	HIP	CON	\$460,000	\$115,000	\$575,000	
Project Totals		\$3,850,830	\$1,181,764	\$5,032,594		

	Project Notes								
	Action Add to TIP Date 8/23/2018 Type Amend								
	Remarks								
	Action adjust Date 11/3/2020 Type M								
	Remarks	Combined with Grovelan	d inters	ection project	: - \$1,13	2,430			
	Action	Change Terminus	Date	5/28/2021	Туре	Amend			
	Remarks	Change from Culeoka Dr	to Rod a	and Reel St					
	Action								
	Remarks	Add to \$460,000 HIP fund	ds for ex	panded scope	е				
Action Change Terminus Date 12/9/2021 Type					Type	Amend			
	Remarks	Change from Rod and Re	el Stree	t to Deana Ro	ad				
	Action		Date		Type				
	Remarks			•					
	Action		Date		Type				
	Remarks								
	Action		Date		Type				
	Remarks								
	Action		Date		Type				
	Remarks								
	Action		Date		Type				
_	Remarks								

Mississippi Gulf Coast Metropolitan Planning Organization FY2023-2026 Transportation Improvement Program (TIP)



County	Jackson	Agency	Ocean Springs	
Improvement Type	Pedestrian		Route	Government Street
Project Termini	Hanley Road to Hanshaw Road			
Project Description	Improved sidewalks and pedestrian bridge over bayo	ou		



FY	Source	Phase	Federal	Match	Total
2014	TMA	CON	\$827,079	\$206,769	\$1,033,848
2022	TMA	CON	\$230,000	\$57,500	\$287,500
2022	HIP	CON	\$285,000	\$71,250	\$356,250
	Proje	ct Totals	\$1,342,079	\$335,519	\$1,677,598

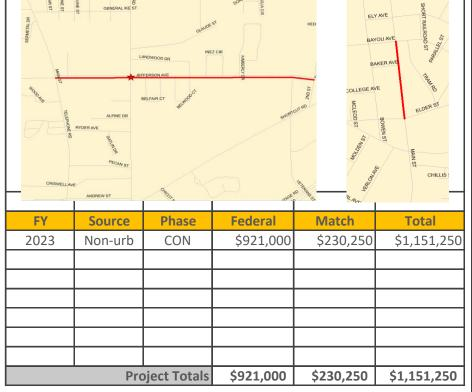
Project Notes									
Action	Added to TIP	Date	11/30/2011	Type	Amend				
Remarks	\$889,679 STP								
Action	Termini Change	Date	1/1/2012	Type	Amend				
Remarks	"Hanley Rd to Davis Bayo	u" to "F	lanley Rd to B	eachvie	w Rd"				
Action	Termini Change	Date	10/1/2012	Type	Amend				
Remarks	"Hanley Rd to Beachview	Rd" to	"Hanley Rd to	Hansha	w Rd"				
Action	Change CON year	Date	9/1/2013	Туре	Mod				
Remarks	From FY2013 to FY2014								
Action	Funding increase	Date	4/1/2014	Type	Mod				
Remarks	Add \$137,400 STP (signal) Add \$3	30,000 STP (si	dewalks)				
Action	Break out PH II funds	Date	4/1/2021	Type	Mod				
Remarks	Line item \$230,000 for Pl	H II	-						
Action	Add funds for PH II	Date	10/31/2021	Type	Amend				
Remarks	Add \$285,000 HIP								
Action		Date		Type					
Remarks			-						
Action		Date		Type					
Remarks									
Action		Date		Туре					
Remarks									





County	Jackson Agency	Moss Point	
Improvement Type	Intersection	Route Jef	ferson Avenue
Project Termini	at Macphelah Drive & Main Street		

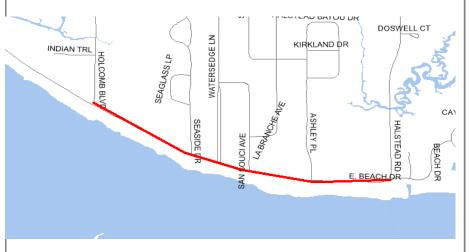
~800' of 5' sidewalk on Main Street and .9 mile on one side of Jefferson Street and intersection improvements at Macphelah Drive



Project Notes									
Action	Add to TIP	Date	8/23/2018	Type	Amend				
Remarks	Project #1 added as Jefferso	on St Sic	lewalks - \$412	2,000					
Action	Add to TIP	Date		Type					
Remarks	Project #2 added as Macph	elah Dr	Intersection -	\$509,0	00				
Action	Combined projects	Date	7/16/2019	Туре	Mod				
Remarks	Combined Projects #1 & #2	- \$921,	000						
Action		Date		Type					
Remarks									
Action		Date		Type					
Remarks									
Action		Date		Type					
Remarks									
Action		Date		Type					
Remarks									
Action		Date		Type					
Remarks									
Action		Date		Type					
Remarks									
Action		Date		Type					
Remarks									



County	Jackson	Agency	Ocean Springs	
Improvement Type	Mutiuse pathway		Route	East Beach Drive
Project Termini	Holcomb Boulevard to Halstead Road			
Project Description	Safe access for bicyclists and pedestrians			
,				



FY	Source	Phase	Federal	Match	Total
2023	TMA	CON	\$384,000	\$96,000	\$480,000
	Pro	oject Totals	\$384,000	\$96,000	\$480,000

	F	Project No	tes		
Action	Add to TIP	Date	8/23/2018	Туре	Amend
Remarks					
Action	Move FY	Date	3/30/2022	Туре	Mod
Remarks	Move from 2020	to 2022	•	•	
Action		Date		Туре	
Remarks					
Action		Date		Туре	
Remarks					
Action		Date		Туре	
Remarks					
Action		Date		Туре	
Remarks					
Action		Date		Туре	
Remarks					
Action		Date		Туре	
Remarks					
Action		Date		Туре	
Remarks					
Action		Date		Туре	
Remarks		·			



County	Jackson				Agency	Jackson County				
Improvement Type	Sidewalks					Route	Lemoyn	ie Boulevard		
Project Termini	McCann Ro	ad to 3300 fee	t to the east							
Project Description	New sidew	alks from new	signalized into	ersection. Proje	ect Length: .	64 mile				
Cartton Dr	Big Ridge	Rd				Р	roject Note	es		
	Jac	kson County			Action	Add to TIP	Date	8/1/2020	Type Ame	end
					Remarks	\$262,151	Duto	0, 1, 1010	, 1110	
D 28	Lemovne Blvd M	lcCann Intersection ea	ast 3300 Feet		Action	+ = 0 = , = 0 =	Date		Туре	
MeGa	_coyne biva-iv			Мауле Ln	Remarks				715	
	Lemoyne Blvd		Flicker Dr		Action		Date		Туре	
Lisa Dr Š			Oriole Dr	ardival Rd	Remarks				71-	
D D D D D D D D D D D D D D D D D D D	Southwind Dr	North	orio		Action		Date		Туре	
	~ -	Rue Momay		74	Remarks					
		→ \	St Vincent Or	Tangard Hay O	Action		Date		Туре	
	Nass		Antique Ct		Remarks					
) s/T	helma St	Dismuke Rd	-	3	Action		Date		Type	
FY Source	Phase	Federal	Match	Total	Remarks					
2023 TMA	CON	\$262,151	\$65,538	\$327,688	Action		Date		Туре	
					Remarks					
					Action		Date		Туре	
					Remarks					
					Action		Date		Туре	
					Remarks					
					Action		Date		Туре	
P	roject Totals	\$262,151	\$65,538	\$327,688	Remarks					



County	Jackson	Agency	Jackson County	
Improvement Type	Bridge		Route	MS 614 (Wade-Vancleave Road)
Project Termini	Pascagoula Street to Industrial Road exit			
Project Description	Replacement of the Roy Cumbest Bridge over the Pasca	goula River o	on MS 614.	

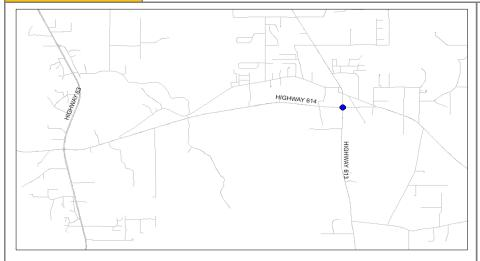


FY	Source	Phase	Federal	Match	Total
2022	Federal	CON	\$4,700,000	\$1,175,000	\$5,875,000
FY	Source	Phase	State	Match	Total
2022	State	CON	\$2,518,835	\$0	\$2,518,835
2022	State	CON	\$11,836,240	\$0	\$11,836,240
	Pro	ject Totals	\$19,055,075	\$1,175,000	\$20,230,075

Project Notes									
Action	Add to TIP	Date	10/31/2021	Туре	Amend				
Remarks									
Action		Date		Туре					
Remarks			•						
Action		Date		Type					
Remarks									
Action		Date		Type					
Remarks									
Action		Date		Type					
Remarks									
Action		Date		Туре					
Remarks									
Action		Date		Type					
Remarks									
Action		Date		Type					
Remarks									
Action		Date		Туре					
Remarks									
Action		Date		Туре					
Remarks									



County	Jackson County	Agency	Jackson County	
Improvement Type	Intersection		Route	Hwy 613
Project Termini	Hwy 614			
Project Description	A roundabout will be constructed to ease traffic congest	ion at this m	ajor intersection	of the growing East Central County area.

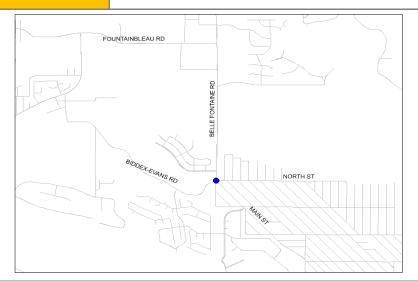


FY	Source	Phase	Federal	Match	Total
	Local	PE			
	Local	ENV			
	Local	ROW	\$0	\$0	\$0
2026	Non-Urb	CON	\$600,000	\$150,000	\$750,000
	Pro	ject Totals	\$600,000	\$150,000	\$750,000

	Project Notes							
Action	Add to TIP	Date	8/4/2022	Туре	Amend			
Remarks	\$600,000							
Action		Date		Туре				
Remarks								
Action		Date		Туре				
Remarks								
Action		Date		Туре				
Remarks								
Action		Date		Туре				
Remarks								
Action		Date		Type				
Remarks								
Action		Date		Туре				
Remarks								
Action		Date		Туре				
Remarks								
Action		Date		Туре				
Remarks								
Action		Date		Туре				
Remarks								



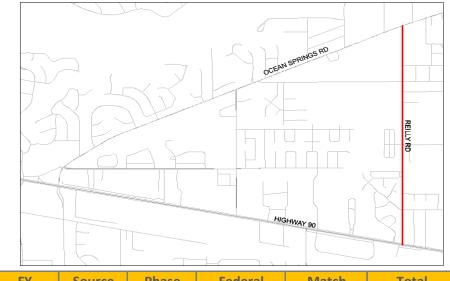
County	Jackson County	Agency	Jackson County			
Improvement Type	Intersection		Route	Biddix Evans Road		
Project Termini	Main Street					
Project Description	This project will redesign the congested and damgerous 5 legged intersection					



FY	Source	Phase	Federal	Match	Total
		PE			
		ENV			
		ROW			
ILL	TMA	CON	\$1,200,000	\$300,000	\$1,500,000
	Pro	ject Totals	\$1,200,000	\$300,000	\$1,500,000

	Project Notes							
Action	Add to TIP	Date	8/4/2022	Туре	Amend			
Remarks	\$1,200,000							
Action		Date		Type				
Remarks								
Action		Date		Type				
Remarks								
Action		Date		Type				
Remarks								
Action		Date		Type				
Remarks								
Action		Date		Type				
Remarks								
Action		Date		Туре				
Remarks								
Action		Date		Type				
Remarks								
Action		Date		Type				
Remarks								
Action		Date		Type				
Remarks			•					

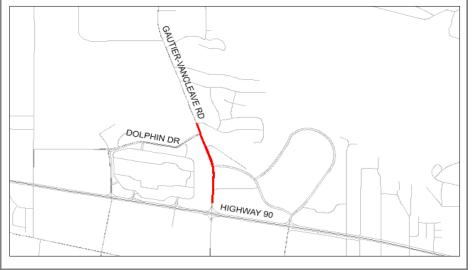
County	Jackson County	Agency	Ocean Springs	
Improvement Type	Reconstruction		Route	Reily Road
Project Termini	Ocean Springs Road to US 90			
Project Description	Widening the roadway to compliant travel lanes and ad	ding a combi	ination of sidewalks a	nd multi-use pathways.



FY	Source	Phase	Federal	Match	Total
		PE			
		ENV			
		ROW			
ILL	TMA	CON	\$756,373	\$189,093	\$945,466
ILL	Non Urb	CON	\$177,681	\$44,420	\$222,101
Project Totals			\$934,054	\$233,513	\$1,167,567

	Project Notes							
Action	Add to TIP	Date	8/4/2022	Type	Amend			
Remarks	\$934,054							
Action		Date		Type				
Remarks			•					
Action		Date		Type				
Remarks								
Action		Date		Type				
Remarks								
Action		Date		Type				
Remarks								
Action		Date		Type				
Remarks								
Action		Date		Type				
Remarks								
Action		Date		Type				
Remarks								
Action		Date		Type				
Remarks								
Action		Date		Type				
Remarks								

County	Jackson County	Agency	Gautier		
Improvement Type	Pedestrian		Route	Gautier-Vancleave Road	
Project Termini	Valleywood to US 90				
Project Description	Sidewalks to fill gap				



FY	Source	Phase	Federal	Match	Total
		PE			
		ENV			
		ROW			
2026	Non Urb	CON	\$215,160	\$53,790	\$268,950
	Pro	ject Totals	\$215,160	\$53,790	\$268,950

	Project Notes							
Action	Add to TIP	Date	8/4/2022	Type	Amend			
Remarks	\$215,160							
Action		Date		Туре				
Remarks			•					
Action		Date		Туре				
Remarks								
Action		Date		Type				
Remarks								
Action		Date		Type				
Remarks								
Action		Date		Type				
Remarks								
Action		Date		Type				
Remarks								
Action		Date		Type				
Remarks								
Action		Date		Type				
Remarks								
Action		Date		Type				
Remarks								



FY2023-2026 Transportation Improvement Program (TIP)

Safety Group

Group Description

The Safety Group is used to fund projects in the MPO's Get2B Safety Program. Gulf Regional Planning Commission serving as staff for the MPO provides planning work described in its Unified Planning Work Program (UPWP) that is used to identify projects to be developed and funded with the Safety Group. The Mississippi Gulf Coast MPO will set aside \$500,000 or 10% (whichever is less) of its annual allocation of STBG funds for projects to enhance the safe mobility of all modes of transportation on the Mississippi Gulf Coast. MPO staff works with FHWA to develop projects that will be eligible for the Federal share payable to amount to 100 percent of the cost of construction of such projects as described in 23 U.S.C. 120 (c) and 23 CFR 652.9. Projects will be selected by GRPC for funding through this program, coordinated with the applicable local public agency and initiated as needed without the requirement of a TIP amendment.

Agency	Project Description	Source	Scope	Date added	Fed. Funds	TIP year
	Traffic Signal Priority - Various intersections in Gulfport					
СТА	and Biloxi	TMA	Intersection	7/20/2017	\$500,000	2022
GRPC	Safety Projects PH II	TMA	Safety		\$1,000,000	2022
GRPC	Safety Projects PH II	TMA	Safety		\$43,907	2022
Long Beach	Railroad Crossing Grade Improvements	MDOT-Safety	Safety	5/25/2022	\$2,500,000	2023
			1			
			1			
		1				
			1			
		'	'		.	_

Projects identified for group funding allocation have no significant environmental impact and therefore are deemed Categorical Exclusions.



FY2023-2026 Transportation Improvement Program (TIP)

Studies/Projects Group

Project "Scoping" is the phase in the Project Development process that moves a recognized problem from an idea through the development of alternatives and environmental screening.

Agency	Project Description	Phase	Funding	Date added	Fed. Funds	TIP year
Bay St. Louis	Multiuse Pathway Study	Scoping	TMA - STBG	8/23/2018	\$8,000	2020
Gulfport	Pavement Management	Scoping	TMA - STBG	12/5/2019	\$80,000	2023
Bay St. Louis	City ADA Improvements	Scoping	TMA - STBG	12/5/2019	\$28,000	2022
Long Beach	Beatline Parkway	ENV	TMA - STBG	12/5/2019	\$150,000	2022
			Requested Federal Earmark	7/12/2021	\$150,000	Illustrative
Gauiter	Railroad Crossing Overpass	Scoping	TMA - STBG	12/5/2019	\$56,888	2021
Diamondhead	City Wayfinding Study	Scoping	TMA - STBG	5/28/2021	\$58,500	2022
Biloxi	Woolmarket Traffic Study	Scoping	TMA - STBG	9/28/2021	\$24,000	2022
Ocean Springs	US 90 @ Wachington Avenue & MLK JR	Scoping	TMA - STBG	5/26/2022	\$120,000	2023



FY2023-2026 Transportation Improvement Program (TIP)

Transportation Alternatives (TA) Group

The Transportation Alternatives (TA) Set-Aside from the Surface Transportation Block Grant (STBG) Program provides funding for a variety of generally smaller-scale transportation projects such as pedestrian and bicycle facilities.

Agency	Project Description	Scope	Date added	Fed. Funds	TIP year
Diamondhead	Monjoy Creek Pathway - Diamonhead Drive to Rotten Bayou		8/23/2019	\$80,000	2022
Hancock County	Washington Street ADA Beach Access		8/23/2019	\$240,000	2022
Gulfport	Old Hwy 49 Sidewalks - Robinson Road to Dedeaux Road	Sidewalks	8/23/2019	\$160,000	2023
Bay St Louis	Beyer Street - Carroll Avenue to Ranch Street	Sidewalks	8/23/2019	\$280,000	2022
Waveland	St. Joseph Street Herlihy Street and Old Spanish Trail	Sidewalks	10/22/2020	\$500,000	2023
Diamondhead	East Aloha Drive PH II Veterans Drive and Kalani Drive	Sidewalks	10/22/2020	\$489,866	2023
Ocean Springs	Hanshaw Road @ Cabildo Place	Ped Signal	10/22/2020	\$82,680	2023
Bay St Louis	Ranch Street Esplanade Street to Athletic Drive	Sidewalks	10/22/2020	\$120,000	2023
Bay St Louis	Pine Street Bay High School	Sidewalks	10/22/2020	\$140,000	2023
Diberville	Lamey Bridge Road - School to Diberville Blvd, Lemoyne Gorenflo	Sidewalks	8/4/2022	\$558,400	2025
Bay St Louis	Seube Street - Washington Street to Old Spanish Trail	Sidewalks	8/4/2022	\$482,126	2026
Bay St Louis	Felicity Street - Dunbar Avenue to Hollywood Boulevard	Sidewalks	8/4/2022	\$546,677	2026
Hancock County	Texas Flat Road - McLoed Park to Hancock High School	Pathway	8/4/2022	\$755,565	

MDOT allocations

Gautier	Martin Bluff Road - Roys Road to Little Bend Place	Sidewalks	7/22/2020	\$646,000	2022
MGCCC	Harrison County Campus	Sidewalks	7/22/2020	\$244,356	2022
MGCCC	Campus Pedestrian Connection Plaza	Ped Improve	12/13/2021	\$305,446	2023
DIberville	Lamey Bridge Road Middle School Pedestrian Improvements	Sidewalks	5/26/2022	\$402,570	2023



FY2023-2026 Transportation Improvement Program (TIP)

Federal Transit Administration (FTA) Program of Projects (POP)

FY	Agency	Project	Fund Source	FTA	Local	Total
		Operating Assistance For Period				
2023	СТА	10/01/23 Through 9/30/24	Sec 5307	\$2,750,000	\$2,750,000	\$5,500,000
2023	СТА	Preventive Maintenance	Sec 5307, 5310	\$2,080,000	\$520,000	\$2,600,000
2023	СТА	Short Range Planning	Sec 5307	\$120,000	\$30,000	\$150,000
2023	СТА	Computer Equipment	Sec 5307	\$20,000	\$5,000	\$25,000
2023	CTA	Shop Equipment	Sec 5307	\$20,000	\$5,000	\$25,000
2023	СТА	ADA Operating Expense	Sec 5307	\$120,000	\$30,000	\$150,000
2023	СТА	Transit Enhancements	Sec 5307	\$80,000	\$20,000	\$100,000
2023	СТА	Purchase Office Equipment	Sec 5307	\$20,000	\$5,000	\$25,000
2023	CTA	Purchase Communication Equipment	Sec 5307	\$80,000	\$20,000	\$100,000
		Purchase Revenue Vehicles and				
2023	CTA	Bus Equipment	Sec 5339a	\$880,000	\$220,000	\$1,100,000
2023	СТА	Purchase Support Vehicles	Sec 5339a	\$108,000	\$21,000	\$129,000
2023	CTA	JARC Purchased Transportation	Sec 5307	\$390,000	\$0	\$390,000
2023	CTA	Mobility Manager	Sec 5307	\$60,000	\$15,000	\$75,000
		Totals		\$6,728,000	\$3,641,000	\$10,369,000

FY		Project	Fund Source	FTA	Local	Total
		Operating Assistance For Period				
2024	CTA	10/01/23 Through 9/30/24	Sec 5307	\$2,887,500	\$2,887,500	\$5,775,000
2024	CTA	Preventive Maintenance	Sec 5307, 5310	\$2,184,000	\$546,000	\$2,730,000
2024	CTA	Short Range Planning	Sec 5307	\$120,000	\$30,000	\$150,000
2024	CTA	Computer Equipment	Sec 5307	\$20,000	\$5,000	\$25,000
2024	CTA	Shop Equipment	Sec 5307	\$20,000	\$5,000	\$25,000
2024	CTA	ADA Operating Expense	Sec 5307	\$128,000	\$32,000	\$160,000
2024	CTA	Transit Enhancements	Sec 5307	\$96,000	\$24,000	\$120,000
2024	CTA	Purchase Office Equipment	Sec 5307	\$20,000	\$5,000	\$25,000
2024	CTA	Purchase Communication Equipment	Sec 5307	\$80,000	\$20,000	\$100,000
2024	CTA	Purchase Revenue Vehicles	Sec 5339 a/b/c	\$768,000	\$192,000	\$960,000
2024	CTA	Purchase Support Vehicles	Sec 5339a	\$120,000	\$30,000	\$150,000
2024	CTA	JARC Purchased Transportation	Sec 5307	\$410,000	\$0	\$410,000
2024	CTA	Mobility Manager	Sec 5307	\$64,000	\$16,000	\$80,000
		Totals		\$6,917,500	\$3,792,500	\$10,710,000

FY		Project	Fund Source	FTA	Local	Total
		Operating Assistance For Period				
2025	CTA	10/01/24 Through 9/30/25	Sec 5307	\$3,050,000	\$3,050,000	\$6,100,000
2025	CTA	Preventive Maintenance	Sec 5307, 5310	\$2,300,000	\$575,000	\$2,875,000
2025	CTA	Short Range Planning	Sec 5307	\$160,000	\$40,000	\$200,000
2025	CTA	Computer Equipment	Sec 5307	\$24,000	\$6,000	\$30,000
2025	CTA	Shop Equipment	Sec 5307	\$24,000	\$6,000	\$30,000
2025	CTA	ADA Operating Expense	Sec 5307	\$144,000	\$36,000	\$180,000
2025	CTA	Transit Enhancements	Sec 5307	\$120,000	\$30,000	\$150,000
2025	CTA	Purchase Office Equipment	Sec 5307	\$24,000	\$6,000	\$30,000
2025	CTA	Purchase Communication Equipment	Sec 5307	\$80,000	\$20,000	\$100,000
2025	CTA	Purchase Revenue Vehicles	Sec 5339 a/b/c	\$432,000	\$108,000	\$540,000
2025	CTA	Purchase Support Vehicles	Sec 5339a	\$128,000	\$32,000	\$160,000
2025	CTA	JARC Purchased Transportation	Sec 5307	\$430,000	\$0	\$430,000
2025	CTA	Mobility Manager	Sec 5307	\$68,000	\$17,000	\$85,000
,		Totals		\$6,984,000	\$3,926,000	\$10,910,000

FY		Project	Fund Source	FTA	Local	Total
		Operating Assistance For Period				
2026	CTA	10/01/25 Through 9/30/26	Sec 5307	\$2,950,000	\$2,950,000	\$5,900,000
2026	CTA	Preventive Maintenance	Sec 5307, 5310	\$2,420,000	\$605,000	\$3,025,000
2026	CTA	Short Range Planning	Sec 5307	\$160,000	\$40,000	\$200,000
2026	CTA	Computer Equipment	Sec 5307	\$24,000	\$6,000	\$30,000
2026	CTA	Shop Equipment	Sec 5307	\$24,000	\$6,000	\$30,000
2026	CTA	ADA Operating Expense	Sec 5307	\$152,000	\$38,000	\$190,000
2026	CTA	Transit Enhancements	Sec 5307	\$120,000	\$30,000	\$150,000
2026	CTA	Purchase Office Equipment	Sec 5307	\$24,000	\$6,000	\$30,000
2026	CTA	Purchase Communication Equipment	Sec 5307	\$80,000	\$20,000	\$100,000
2026	CTA	Purchase Revenue Vehicles	Sec 5339 a/b/c	\$660,000	\$165,000	\$825,000
2026	CTA	Purchase Support Vehicles	Sec 5339a	\$64,000	\$16,000	\$80,000
2026	CTA	JARC Purchased Transportation	Sec 5307	\$450,000	\$0	\$450,000
2026	CTA	Mobility Manager	Sec 5307	\$68,000	\$17,000	\$85,000
		Totals		\$7,196,000	\$3,899,000	\$11,095,000

FY 2023-2026 Transportation Improvement Program Federal Highway Administration Eastern Federal Lands Highway Division

Gulf Coast

Project	Program FY	State	Park, Refuge, Forest or Other Partner Agency	Description	Type of Work	Primary Fund Source	Total Programmed Amount	Funds from Title	Delivered By	Status	Congressional District	FLMA Region
NP GUIS 15(3)	2021	MS		Safety improvements on Park Road - paved shoulders, guardrail	New	REIMB	\$ 1,300,000.00	Title 53	EFLHD	In Design	MS-04	NPS_SE



MISSISSIPPI DEPARTMENT OF TRANSPORTATION 2023 - 2026 STATEWIDE TRANSPORTATION IMPROVEMENT PROGRAM GULF COAST URBANIZED AREA GROUPED PROJECTS

Bridge Replacement

Fiscal Year	Agency	Fund Source	Federal Share	State Share	Total Funds
2023	MDOT/LPA	STBG/NHPP/EARMARK/SFP/LOCAL	\$10,240,000	\$2,560,000	\$12,800,000
2024	MDOT/LPA	STBG/NHPP/EARMARK/SFP/LOCAL	\$1,440,000	\$360,000	\$1,800,000
2025	MDOT/LPA	STBG/NHPP/EARMARK/SFP/LOCAL	\$38,800,000	\$9,700,000	\$48,500,000
2026	MDOT/LPA	STBG/NHPP/EARMARK/SFP/LOCAL	\$1,000,000	\$250,000	\$1,250,000
		SUB-TOTAL FOR Bridge Replacement :	\$51,480,000	\$12,870,000	\$64,350,000

Operation/Maintenance/Minor Reconstruction

Fiscal Year	Agency	Fund Source	Federal Share	State Share	Total Funds
2023	MDOT/LPA	HSIP/NHPP/STBG/SFP/LOCAL	\$15,040,000	\$3,760,000	\$18,800,000
2024	MDOT/LPA	HSIP/NHPP/STBG/SFP/LOCAL	\$2,400,000	\$600,000	\$3,000,000
2025	MDOT/LPA	HSIP/NHPP/STBG/SFP/LOCAL	\$7,200,000	\$1,800,000	\$9,000,000
2026	MDOT/LPA	HSIP/NHPP/STBG/SFP/LOCAL	\$1,000,000	\$250,000	\$1,250,000
	SUB-TOT/	AL FOR Operation/Maintenance/Minor Reconstruction:	\$25,640,000	\$6,410,000	\$32,050,000

Safety

Fiscal Year	Agency	Fund Source	Federal Share	State Share	Total Funds
2023	MDOT/LPA	HSIP/NHPP/STBG/SFP/LOCAL	\$1,200,000	\$133,333	\$1,333,333
2024	MDOT/LPA	HSIP/NHPP/STBG/SFP/LOCAL	\$1,000,000	\$111,111	\$1,111,111
2025	MDOT/LPA	HSIP/NHPP/STBG/SFP/LOCAL	\$1,000,000	\$111,111	\$1,111,111
2026	MDOT/LPA	HSIP/NHPP/STBG/SFP/LOCAL	\$1,000,000	\$111,111	\$1,111,111
		SUB-TOTAL FOR Safety :	\$4,200,000	\$466,666	\$4,666,666

TAP/TE/Recreational Trails/SRTS

Fiscal Year	Agency	Fund Source	Federal Share	State Share	Total Funds
2023	MDOT/LPA	TAP/TE/STBG/SFP/EARMARK/LOCAL	\$1,000,000	\$250,000	\$1,250,000
2024	MDOT/LPA	TAP/TE/STBG/SFP/EARMARK/LOCAL	\$1,000,000	\$250,000	\$1,250,000
2025	MDOT/LPA	TAP/TE/STBG/SFP/EARMARK/LOCAL	\$1,000,000	\$250,000	\$1,250,000
2026	MDOT/LPA	TAP/TE/STBG/SFP/EARMARK/LOCAL	\$1,000,000	\$250,000	\$1,250,000
		SUB-TOTAL FOR TAP/TE/Recreational Trails/SRTS:	\$4,000,000	\$1,000,000	\$5,000,000
		Grand Total :	\$85,320,000	\$20,746,666	\$106,066,666

The projects contained in this 'Grouped" list are not individually listed in the STIP. These projects individually or cumulatively have no significant environmental impact and therefore are deemed Categorical Exclusions. Additional grouped projects may be found in other volumes of the STIP.



2023 - 2026 STATEWIDE TRANSPORTATION IMPROVEMENT PROGRAM MISSISSIPPI DEPARTMENT OF TRANSPORTATION ALL STIP PROJECTS FOR GULF COAST MPO

County: Harrison

Total Project Cost: Project Title: SR 601/CANAL ROAD HARRISON COUNTY - DEBT SERVICE STIP ID: 240200

\$130,000,000

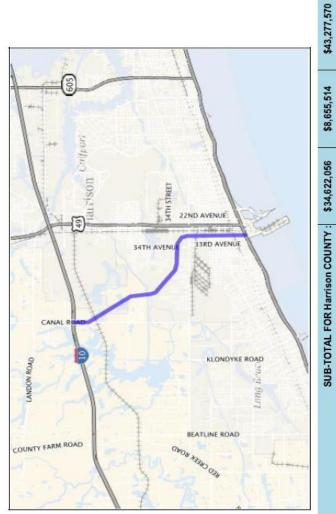
Route: MS 601/CANAL ROAD

Fund Source: Project Length: 5 Miles

STP/NHS/BOND/SFP/NHPP

- Inject II	Scope of Work	Resp Agcy	Phase	Fed	State/Local	Total Cost Est
501561/602000 2023	3 Grade Drain Bridge Pave	MDOT	OTH/AC	\$6,641,600	\$1,660,400	\$8,302,000
Fermini: SR 601 (CA	Termini: SR 601 (CANAL RD) BT PORT/I-10					
501561/602002 2023	3 Grade Drain Bridge Pave	MDOT	OTH/AC	\$2,168,664	\$542,166	\$2,710,830
fermini: H.E.L.P. Pro	Termini: H.E.L.P. Projects - Debt Service Harrison (B)					
501561/602000 2024	4 Grade Drain Bridge Pave	MDOT	OTH/AC	\$6,641,600	\$1,660,400	\$8,302,000
rermini: SR 601 (CA	Termini: SR 601 (CANAL RD) BT PORT/I-10				<u> </u>	- O-1
501561/602002 2024	4 Grade Drain Bridge Pave	MDOT	OTH/AC	\$2,168,664	\$542,166	\$2,710,830
rermini: H.E.L.P. Pro	Termini: H.E.L.P. Projects - Debt Service Harrison (B)					
501561/602000 2025	5 Grade Drain Bridge Pave	MDOT	OTH/AC	\$6,641,600	\$1,660,400	\$8,302,000
ermini: SR 601 (CA	Termini: SR 601 (CANAL RD) BT PORT/I-10			650 000 570		
501561/602002 2025	5 Grade Drain Bridge Pave	MDOT	OTH/AC	\$2,168,664	\$542,166	\$2,710,830
ermini: H.E.L.P. Pro	Termini: H.E.L.P. Projects - Debt Service Harrison (B)	3				
501561/602000 2026	6 Grade Drain Bridge Pave	MDOT	OTH/AC	\$6,022,600	\$1,505,650	\$7,528,250
ermini: SR 601 (CA	Termini: SR 601 (CANAL RD) BT PORT/1-10					
501561/602002 2026	6 Grade Drain Bridge Pave	MDOT	OTH/AC	\$2,168,664	\$542,166	\$2,710,830
Termini: H.E.L.P. Pro	Termini: H.E.L.P. Projects - Debt Service Harrison (B)					
	SUB-TOTAL	SUB-TOTAL FOR STIP ID 240200 :	240200 -	\$34 622 056	\$8 655 514	\$43 277 570

This project details the repayment of debt service on a \$102,000,000 HELP bond issue for the construction of Canal Road. This project uses Advance Construction. See the explanation in the Introduction for a description of this funding technique.



MS Gulf Coast TIP: Updates, Amendments and Modifications Tracker

October 2013 Amendments/Modifications:

- Gulfport Pass Road Traffic Signals/16 intersections \$444,000 STP
- Jackson County Hwy 609/Old Fort Bayou Rd \$1,493,640 STP
- D'Iberville Big Ridge Rd & D'Iberville Blvd/1-10, Dewey Lawrence, South \$2,938,778 STP
- · Jackson County Lemoyne Blvd/Brittany Ave \$308,000 STP
- Gulfport Courthouse Rd/Pass Rd to US 90 \$2,683,532 STP
- Bay St. Louis Old Spanish Trail Lighting/Main St to City Limits \$640,640 STP

Increase Funding (amendment)

- · Biloxi Popps Ferry /Cedar Lake to D'Iberville Blvd Add \$5,000,000 STP for a total of \$7,204,800 STP
- Pascagoula Hospital Rd/Old Mobile Hwy to US 90 Add \$1,798,817 STP for a total of \$2,293,217 STP
- Gautier Martin Bluff Rd/Gautier-Vancleave Rd to Frontage Rd Add \$2,392,005 STP for a total of \$3,328,005 STP

Remove Project (amendment)

- Pascagoula Ingalls Ave/Chicot Rd. & Martin St. \$396,000 STP
- Harrison County Hwy 605 Frontage Rd./Lorraine Rd to 2000' North \$726,800 STP
- D'Iberville Automall Pkwy & Rodriguez St./D'Iberville Blvd to I-110 \$200,000 STP
- Gulfport Seaway Rd Pedestrian Path/Three Rivers Rd to Lorraine Rd \$788,304 STP

Modifications

- · Biloxi Popps Ferry Rd/Cedar Lake Rd to D'Iberville Blvd Move from FY 2013 to FY 2015
- Gulfport 28th St/34th Ave to 23rd Ave Move from FY 2012 to FY 2014
- Jackson County Old Fort Bayou Rd/Yellow Jacket Rd Move from FY 2014 to FY 2015
- · Biloxi Popps Ferry Road Extension/Pass Road to US 90 Move from FY 2012 to FY 2018
- Gulfport Seaway Rd/Three Rivers Rd to 1 mile east Move from FY 2013 to FY 2014
- Pascagoula Hospital Rd/Old Mobile Hwy to US 90 Move from FY 2015 to FY 2016
- Bay St Louis Old Spanish Trl/City Limits to Main St Move from FY 2013 to FY 2014
- Gautier Martin Bluff Rd/Gautier-Vancleave Rd to Frontage Rd Move from FY 2013 to FY 2016
- Gulfport Deadeaux Rd/ Three Rivers rd to Hwy 605 Move from FY 2013 to FY 2015
- · Gulfport Ship Island Terminal Project/ Bert Jones Yacht Basin Move from FY 2013 to FY 2015
- Bay St. Louis US 90 Pedestrian Path/BSL Bridge to Main St Move from FY 2013 to FY 2015
- Ocean Springs Government St/Hanley Rd to Hanshaw Rd Move from FY 2013 to FY 2014
- D'Iberville D'Iberville Blvd/Central Ave to Automall Pkwy Move from FY 2013 to FY 2015
- Pass Christian Cedar Ave/RR to US 90 Move from FY 2015 to FY 2018

- Biloxi Reynoir St and Jackson St/Downtown Biloxi Move from FY 2014 to FY 2015
- Harrison County Biloxi River Bridge/Lorraine Rd Move from FY 2013 to FY 2014
- · Gautier Hwy 57/Brown Rd Move from FY 2013 to FY 2015
- Moss Point Main St/South to Jefferson Move from FY 2013 to FY 2015
- Moss Point Second St/East Moss Point Move from FY 2014 to FY 2015

March 2014 Amendments/Modifications:

- Ocean Springs Porter Ave/Martin Avenue to Howard Ave Move from FY 2013 to FY 2018
- Gulfport Deadeaux Road/Three Rivers Rd to Hwy 605 Move from FY 2015 to FY 2016
- Bay St. Louis US 90 Pedestrian Path/BSL Bridge to Main St Move from FY 2015 to FY 2016
- · D'Iberville D'Iberville Blvd/Central Ave to Automall Pkwy Move from FY 2015 to FY 2016
- Harrison County Biloxi River Bridge/Lorraine Rd Change from FY 2014 to FY 2015
- Gautier Hwy 57/Brown Road Change from FY 2015 to FY 2016
- Gulfport Pass Road Signal System/16 intersections Change from FY 2014 to FY 2015
- Gulfport Courthouse Rd/Pass Rd to US 90 Change from FY 2018 to FY 2017
- D'Iberville D'Iberville Blvd and Big Ridge Rd/ I-10 ramps Change from FY 2015 to FY 2016
- Bay St Louis Old Spanish Trl/Main St to Waveland Limits Change from FY 2015 to FY 2016

April 2014 Amendments/Modifications:

· Ocean Springs – Government St - Hanley to Hanshaw add funds - \$167,300

June 2014 Amendments/Modifications:

Amendments

- Ocean Springs Porter Avenue/Martin Avenue to Howard Avenue. Remove Project.
- · Jackson County Hwy 57/Old Spanish Trl to US 90. Remove Project.
- CTA Purchase replacement mobile surveillance equipment. \$128,000 (FTA) \$32,000 (CTA) Add Project.
- · CTA Expansion of the Gulfport Transit Center Intermodal Hub. \$6,560,000 (FTA) \$1,640,000 (CTA) Add Project.

October 2014 Amendments/Modifications:

Modifications

Advance construction strategy was implemented

March 2015 Amendments/Modifications:

Modifications

Added \$1,550,000 in TE funds under the TAP group in 2015

June 2015 Amendments/Modifications:

Modifications

- Harrison Co.–Biloxi River Bridge. Move \$3,000,000 STP into FY14 from FY15. Leave balance of \$1,211,197 STP in FY16.
- Gautier Martin Bluff Rd. Add ROW Phase. \$3,199,682 Fed. Earmark
- CTA Change funding fiscal year. Expansion of Gulfport Transit Center Intermodal Hub. Move and split \$6,560,000 in FY 2015 to FY 2016 (\$3,280,000) and FY 2017(\$3,280,000).

Group Project Adjustments

- · D'Iberville Add project to Safety Group. D'Iberville Blvd and Boney Ave. Traffic signal. \$125,000 STP at 100%.
- · D'Iberville Remove project from Bike/Ped/Transit Group. D'Iberville Blvd/Central Ave to Automall Pkwy. \$97,002 STP
- · GRPC Adjust funding for safety projects to reflect each county's MOU.
- Long Beach Added study. Pineville Rd. \$60,000
- Diamondhead Added study. Circulation. \$60,000

Amendments

Remove from TIP

- · Gulfport Ship Island Terminal Project. \$560,301 STP
- Pass Christian Cedar Ave/ Railroad to US 90. \$163,570 STP

Add to TIP

- Waveland Waveland Avenue Sidewalk Project: \$1,264,000 STP
- · Gulfport Landon Road Widening Project PH I: \$1,000,000 STP
- · Gulfport Airport Road Improvements: \$550,000 STP
- · Pass Christian North Street Sidewalks: \$452,800 STP

October 2015 Amendments/Modifications:

Amendment: Added to TIP

· Biloxi - Popps Ferry Road. Submarine Cable. \$749,000 STP (Request made by MDOT)

November 2015 Amendments/Modifications:

- Move Moss Point Main Street sidewalks project from FY17 to FY18
- Move Jackson County Hwy 609 @ Old Fort Bayou from FY18 to FY19

- Move Pascagoula Hospital Road from FY17 & 18 to FY16 & 17
- Move Biloxi Popps Ferry Extension from FY19 to FY18
- · Adjust D'Iberville Big Ridge Road project AC funding split
- Move Gulfport Courthouse Road project from FY17&18 to FY16&17
- Move Gautier Martin Bluff Road project from FY16 & 17 to FY17 &18
- · Adjust Biloxi River Bridge AC funding split
- Move Jackson County Lemoyne Blvd @ Brittany Ave from FY16 to FY17

June 2016 Amendments and Modifications

- Add MDOT project: Bridge Group #107213-10100 (FY2016) I-10 Widening from Hwy 57 to the Alabama State Line. (Funding for preliminary engineering phase total \$750,000 (\$600,000 Federal, \$150,000 State/Local))
- · Increase Funds \$259,260 for Gulfport's Dedeaux Road project
- · Increase Funds \$676,270 for Gulfport's Courthouse Road project
- · Increase Funds \$1,208,133 for Gulfport's Landon Road project
- Remove Gautier Hwy 57 & Brown Road Signal Project at LPA request
- Remove D'Iberville Big Ridge and D'Iberville Blvd Project at LPA request
- · Add Waveland, Nicholson Ave overlay and widening, \$800,000 STP
- Add Diamondhead, Golf Club Drive Roundabout, \$200,00 STP
- Add Diamondhead, I-10 interchange lighting, \$400,00 STP
- Add Long Beach, Pineville Road sidewalks, \$1,000,000 STP
- Add D'Iberville Popps Ferry Realignment, \$2,938,779 STP
- Add Jackson Co. Signal at Lemoyne and McCann, \$360,000 STP
- Add Jackson Co. Yellow Jacket Street sidewalks, \$160,000 TAP
- · Add Gulfport Seaway Road Multiuse Pathway, \$788,304 TAP
- Add Bay-Waveland School District Pine street sidewalks, \$244,000 TAP

<u>Coast Transit Authority (CTA) Amendment(s):</u>

- Sec 5307 Preventive Maintenance Increase to total \$1,663,000 (federal \$1,330,400, local \$332,600)
- Sec 5307 JARC Purchased Transportation Increase to total \$380,000 (federal \$380,000, local \$0)
- Sec 5310 New Freedom Services Increase to total \$840,000 (federal \$672,000, local \$168,000)
- Sec 5307 Mobility Manager Increase to total \$75,000 (federal \$60,000, local \$15,000)
- Sec 5307 Gulfport Intermodal Hub Increase to total \$8,345,000 (federal \$6,676,000, local \$1,669,000)
- Add New Project: Sec 5339 Gulfport Hwy 90 Tram Bridge Project Total \$9,856,000 (federal \$7,884,800, local \$1,971,200)

September 2016 Amendments/Modifications:

- Lemoyne and Brittany (Jackson Co.) received additional funds and was moved to 2016
- · Courthouse Road (Gulfport) received additional funds and was moved to 2016
- Dedeaux Road (Gulfport) received additional funds and was moved to 2016
- · Main Street (Moss Point) sidewalks were moved into 2016
- Hospital Road (Pascagoula) was divided into two projects (Phase 1 in FY16, Phase 2 in FY17)

Febraury 2017 Amendments and Modifications

Amendments:

- Remove Bay St Louis, Old Spanish Trail lighting (\$640,640 STP)
- Remove Bay St Louis, Hwy 90 multiuse pathway (\$164,800 STP)
- Add Diamondhead, Aloha Dr widened shoulder (\$136,400 TAP)
- Add Diamondhead, Noma Dr multiuse pathway (\$430,400 TAP)
- Add Diamondhead, Golf Club Dr sidewalk extension (\$400,000 STP)
- Add Ocean Springs, Porter Ave bike/ped improvements (\$930,000 STP)
- Add Gulfport, Ship Island Ferry program upgrades (\$1,156,913 Earmark)
- Add Gulfport, Hwy 90 and 20th Ave Improvements (\$507,169 STP)
- Funding Increase, Gulfport, Dedeaux Rd by \$1,573,635 STP in FY17
- Funding Increase, Gulfport, Courthouse Rd by \$623,598 STP in FY17

Coast Transit Authority (CTA) Amendment(s):

- · CTA Funding Increase: Computer Equipment, Sec 5307 increase from \$16,000 to \$24,000
- CTA Additional Funds: Expand Gulfport Multimodal Hub, Sec 5307 \$8,878,408 FY18
- CTA Additional Funds: Gulfport/Hwy 90 Bike/Ped/Tram Bridge, Sec 5339 \$8,925,500 FY18

Modifications:

- Bay-Waveland School District, Pine Street moved FY17 to FY18
- · Gulfport, Seaway Road moved from FY17 to FY18
- Gulfport, Airport Road moved FY17 to FY19
- · Jackson Co, Lemoyne/McCann moved from FY17 to FY18
- \cdot $\,$ Jackson Co, Hwy 609 & Old Fort Bayou moved from FY19 to FY20 $\,$
- · Jackson Co, St. Martin N Elementary moved from FY20 to FY18
- · D'Iberville Boney/D'Iberville Blvd moved from FY17 to FY18

- · D'Iberville Popps Ferry Realignment advance construction over FY18 and FY19
- · Biloxi Popps Ferry Extension advance construction over FY18 and FY19
- · Diamondhead, Golf Club Drive Roundabout moved from FY18 to FY17
- · Waveland, Waveland Ave moved from FY19 to FY18
- Long Beach, Pineville Road moved from FY20 to FY17

May 2017 Amendments & Modifications

Amendments:

- Long Beach, Changed Pineville Road project termini from Alexander Road to Harper-McCann School
- Waveland, Changed Waveland Ave project termini from Dubuc Lane to the city park south of CSX RR tracks City elected not to change termini
- Gulfport, Add Ship Island Ferry Terminal Improvement Project, Earmark Funds \$1,156,913

Modifications:

- Pascagoula, Decrease Hospital Road Phase 2 FY17 STP/Non-urban funds by \$142,274, total is \$1,250,943
- Pascagoula, Increase Hospital Road Phase 1 FY16 STP/Non-urban funds by \$356,766, total is \$1,256,766
- · Biloxi, move Popps Ferry Extension from FY18/19 to FY19/20
- Gulfport, Add \$383,000 STP to Courthouse Road in FY17
- · Hancock Co, Change Beach Access Study termini from Buccaneer State Park to Lakeshore Drive
- GRPC, Add STP group funds to Get To B safety projects, phase 2 development \$150,000
- GRPC, Add STP group funds to Get To B professional development safety series \$12,000
- Jackson Co, Add STP group funds to the Countywide Bike Plan Study, increase from \$80,000 to \$91,463

August 2017 Amendments & Modifications

Amendments:

- Removal of 3 Diamondhead projects from the TIP: Golf Cart Drive Sidewalks, Golf Cart Drive Roundabout & Noma Drive Multi-use Pathway
- · Removal of Biloxi Sidewalk project on Reynoir and Jackson Streets

Modifications:

- Waveland, increase funds for FY17 Waveland Sidewalk Study from \$80,000 to \$82,641
- · Biloxi, add the Biloxi Rail Corridor Study for \$150,000 FY18 STP-Study Group
- · Pascagoula, Move Hospital Road Ph. 2 from FY17 to FY18
- Bay St Louis, Move Carrol Ave SRTS project from FY17 to FY18
- Diamondhead, Move I-10 lighting project to FY18 to align with MDOT reconstruction project
- Gautier, Remove Advance Construction for Martin Bluff Road, project in FY19
- · D'Iberville, Remove Advance Construction for Popps Ferry Realignment, project in FY20
- Long Beach, Termini Correction on Pineville Rd sidewalks from Royal Dr to Willow Creek Dr
- · Biloxi, include TIP Page for Popps Ferry Bridge replacement earmark funds (not programmed at this time)

December 2017 Amendments & Modifications

Amendments:

- Pascagoula, Increase Hospital Road Phase 1 funds by \$55,706, new total is \$1,312,472
- Pascagoula, Increase Hospital Road Phase 2 funds by \$293,852 and \$170,140 for RR costs, new total is \$1,714,935

Modifications:

- D'Iberville, Increase Boney Ave Signal STP allocation by \$73,500, new total is \$198,950
- Diamondhead, increase STP allocation for I-10 lighting project by \$48,485, new totla is \$448,485

January 2018 Amendments & Modifications

Modifications:

- Gautier, Split project between FY19 & 20, adjustNon-Urban funds allocation to reflect available balances and shift remaining funding to STP-TMA as the funding source. All totals remain the same.
- GRPC Traffic Signal Prioritization Project funding increase from \$40,000 to \$50,000 in FY2018
- Jackson County, Shift the McCann Road Overpass Study from FY17 to FY18 to reflect actual obligation year
- · Biloxi, Adjust ROW phase for Popps Ferry Road Extension. Shift from FY17 to FY18 and update earmark funds with available federal balances. ROW costs exceeded available federal funds, city is covering balance so match will exceed the original 20% match requirement.

March 2018 Amendments & Modifications

Amendments:

Biloxi, Increase funds for Popps Ferry Submarine Cable by \$429,000. Increase from \$749,000 to \$1,178,000

Modifications:

- · Diamondhead, Include a technical study on E. Aloha drive from Veterans to Kalani Drive in the FY18 study/projects group
- Pass Christian, include replacement of the Clark Ave. Bridge in the FY18 study/projects group

NOTE: at March1 MPO-TPC meeting new TIP handbook policies were adopted which included a funding increase cap of 20%. This applies to project toals currently on the 2017-2020 TIP and original award totals of projects added to the TIP after March 1, 2018.

April 2018 Amendments & Modifications

Modification:

- Diamondhead, Increase funds for Interchange lighting project by \$89,697 STBG. Increase from \$448,485 to \$538,182 which maxes out their 20% increase capacity for this project.
- Jackson County, Move St. Martin N. Elementary sidewalk project from FY18 to FY19
- Pass Christian, Move Clark Street birdge replacement project from FY18 to FY19

August 2018 Amendments & Modifications

Amendments:

- Gulfport, Landon Road add \$751,867 STBG. Increase from \$2,208,133 to \$2,960,000 STBG
- · Bay-Waveland School District, remove Pine St. sidewalk project from the TIP
- · Gulfport, Add Dedeaux Rd (Ph. 2) Hwy 605 to Jessica Ln. to TIP Illustrative List \$3,760,000
- Bay St Louis, Add Beyer Dr. sidewalks from Carrol Ave. to Ranch St. in FY19, \$280,000 TAP
- · Diamondhead, Add Montjoy Creek pathway from Diamondhead Drive to Rotten Bayou in FY 19, \$80,000 TAP
- Hancock Co., Add Washington St. Accessibility around S. Beach Blvd to FY19, \$240,000 TAP
- · USM-Gulf Park, Add Gulf Park Dr. sidewalk from Bear Point to north of Hardy Hall in FY19, \$231,400 TAP
- Gulfport, Add Old Hwy 49 sidewalk from Oak Ln. to Robinson Rd. in FY20, \$160,000 TAP
- Gulfport, Add multiple school zone improvement projects to FY20, \$210,278 STBG
- · Biloxi, Add Main St. and CSX rail line crossing to FY20, \$150,000 STBG
- Ocean Springs, Add East Beach Dr. from Holcomb Blvd. to Halstead Rd. to FY20, \$384,000 STBG (BPT)
- Bay St Louis, Add Washington St. sidewalks from Old Spanish Trl. To St. Francis St. in FY20, \$120,000 STBG (BPT)
- · Ocean Springs, Add Ocean Springs Rd. from US 90 to Culeoka Dr. to FY21, \$2,258,400 STBG
- · Moss Point, Add Jefferson St. sidewalks to include portion on Main St to 2nd St. to FY21, \$412,000 Non-urban STBG
- · Harrison Co, Add Landon Rd. reconstruction from Coleman Rd. to 34th St. to FY21, \$1,360,000 STBG
- Long Beach, Add Pinvile sidewalks ph. II from Harper MCCaughan to klondyke Rd. to FY21, \$400,000 STBG (BPT)
- Long Beach, Add Klondyke and Commission Rd. intersection to FY22, \$760,000 STBG
- · Biloxi, Add Woolmarket Rd. sidewalks from Airport Rd. to Lorraine Rd. in FY22, \$880,000 TAP
- · Moss Point, Add Macphelah Rd. and Jefferson St. intersection to FY22, \$509,000 Non-urban STBG
- · Waveland, Change termini on Nicholson Ave. from Beach Blvd. to Jeff Davis Ave.

Modifications:

- Gulfport, Seaway Road add \$157,660 funds. Increase from \$788,304 to \$945,964.
- · Biloxi Woolmarket Sidewalks Changed funding source from TAP to STBG
- Gulfport, 20th Ave. move from FY18 to FY19 (obligated in FY18)
- · Diamondhead, E. Aloha Dr. move from FY18 to FY19
- · Biloxi, Popps Ferry Extension. Move from FY 19 to FY22.
- · Gulfport, Airport Rd. Move project to the Illustrative List

- · Biloxi, move Popps Ferry bridge replacement to TIP Illustrative List, no MPO funds
- D'Iberville, move Popps Ferry Rd. from D'Iberville Blvd. to Belle St. to TIP Illustrative List \$2,938,780

October 2018 Modifications and Amendments

- Waveland Waveland Ave Sidewalks, add \$210,560 TAP From \$1,052,800 to \$1,263,360
- · Biloxi Cedar Lake Bridge Move all funds for project into FY 22 \$300,000 +\$260,000

November 2018 Modifications and Amendments

- Diamondhead Move East Aloha Study from FY18 to FY19 MODIFICATION
- City of Gulfport Approve US 49 Pedestrian Study \$120,000 STBG \$150,000 Total MODIFICATION (11-29 TPC)
- City of Gulfport Courthouse Road add \$192,000 from \$4,336,400 to \$4,528,400 MODIFICATION

February 2019 Modifications and Amendments

· Clark Ave Bridge project LPA change from Pass Christian to Harrison County - MODIFICATION

March 2019 Modifications and Amendments

- Moss Point Interstate Commerce Area Study \$80,000 STP MODIFICATION by poll vote
- · City of Gulfport Courthouse Road add \$180,000 (for improvemtents to rough surface) MODIFICATION
- · City of Gulfport Landon Road Break out RR work from approved total MODIFICATION

April 2019 Modifications and Amendments

Jackson County - St. Martin Elemntary Sidewalks TAP - Increase from \$160,000 to \$192,000 MODIFICATION

May 2019 Modifications and Amendments

· MDOT - bridge replacement project on US 49 between O'Neal Road and School Road. \$5,000,000 TOTAL AMENDMENT

July 2019 Modifications and Amendments

- MDOT add \$6,500,000 to MDOT's Gulf Coast UZA 2019 Safety Group MODIFICATION
- Pascagoula add Market Street Signalization Project. \$745,000 (HIPF) AMENDMENT
- · Moss Point Combine Jefferson Ave intersection project and JeffersoonAve/Main sidewalk project. \$921,000 MODIFICATION

October 2019 Modifications

Grouped Projects

- Harrison County. Clark Road Bridge project Move from 2019 to 2020
- · Ocean Springs. Wayfinding Study Move from 2019 to 2020
- · Gulfport. Electric Vehicle Charging Station Study Remove from TIP
- Harrison County. Active Living Initiative Move from 2019 to 2020
- Diamondhead. Commercial Corridor District Study Move from 2019 to 2020
- Bay St. Louis. Multiuse Pathway Study Move from 2019 to 2020
- Gulfport US 49. Pedestrian Safety Study Move from 2019 to 2020
- Moss Point. Interstate Commerce Area Study Move from 2019 to 2020
- Pass Christian. North Street Sidewalks Move from 2019 to 2020
- GRPC/CTA. TSP project Move from 2019 to 2020

Other Projects

- · Gulfport. Landon Road Move from \$1,751,867 from 2019 and added it to the \$1,208,133 already in 2020.
- · Jackson County. Hwy 609 @ Fort Bayou Road Move from 2020 to 2021
- · Gulfport. Increase fudning for Courthouse Road by \$210,566
- · Biloxi. Breakout \$20,000 from existing alocation for RR Diagnostics

December 2019 Changes

Gulfport - Interconnecting Gulfport, BUILD Grant Award \$20,460,000 (Also add to the 2040 MTP.) AMENDMENT

Gautier - Martin Bluff Road (increase federal funding by \$1,442,074) AMENDMENT

CTA - Facility Rehab & Renovations (CTA garage renovation - increase FTA 2020 funding by \$792,989 from \$200,000 to \$992,989) AMENDMENT

GRPC Safety Projects

Harrison - \$362000 to \$318,346, Hancock - \$350,000 to \$331,996, Jackson - \$287,000 to \$393,565 MODIFICATION

Diamondhead - Increae Aloha Drive by \$27,280 to \$163,680 MODIFICATION

Added Studies approved at the TPC meeitng on December 5th to Study Group MODIFICATION

Gulfport - Reduced Airport Road by \$402,915 and added the same amount to Courthouse Road MODIFICATION

Gulfport - 28th Street. Add \$117,719.19 STBG. From \$4,500,000 to \$4,617,719 STBG

February 2020 Changes

MDOT - Increased funding in the FY 2020 Bridge Group from \$125,000 to \$15,000,000 Gautier - Move RR crossing study from FY2020 to FY2021

March 2020 Changes

Gulfport BUILD project modification. Separate into phases

March 2020 Changes

Added funds to \$1,606 to Ocean Springs Wayfinding Study MODIFICATION

June 2020 Changes

Gulfport - Seaway Road Pathway increase from \$945,964 to 1,105,964 MODIFICATION Gulfport - 20th Avenue increase from \$507,169 to \$607,169 MODIFICATION Diberville - Mallet Road Study \$80,000

July 2020 Changes

Add TA funds for Martin Bluff Road in Gautier from Roy's Road to Little Bend Place for \$646,000 (federal) - \$808,000 (total) and a pedestrian connection plaza for Mississippi Gulf Coast Community College Jeff Davis Campus in Gulfport for \$244,356 (federal) and \$305,446 (total) MODIFICATION

I-10 Connector Road (Cook Road) between Hwy 609 and Hwy 15 near I-10 Jackson and Harrison Counties. Local funds of \$8,279,616 and federal earmark funds of \$654,289 AMENDMENT

July 2020 Changes

Increase Gulfport School Zone Safety by \$42,056 (20%) to \$252,333 MODIFICATION

September 2020 Changes TIP UPDATE

CTA 2023 - 2024 POP

JCCAC Bus rehab

Bay St Louis - Hwy 603 I-10 to US 90 \$180,000

Gulfport - US 49 Creosote Road to Turkey Creek \$2,162,720

D'Iberville - Brodie Road at Automall Parkway \$432,000

Long Beach - 28th Street at Klondyke Road \$800,000

Ocean Springs - Ocean Springs Road at Groveland \$1,132,430

D'Iberville - Suzanne Drive at Automall Parkway \$480,000

Pass Christian - Menge Avenue to Espy Avenue \$2,591,038

Bay St Louis - Old Spanish Trail Seube Street to Main Street \$600,000

Gautier - Martin Bluff Gautier-Vancleave Road to Martin Bluff Elementary \$720,000

Jackson County - Lemoyne Bloulevard McCann Road to 3300 feet east \$262,151

Long Beach - Pineville Road Seal Avenue to Railroad Street \$600,000

Hancock County - Lakeshore Road Beach Road to Lower Bay Road \$480,000

Harrison County - Bethel Road & Success Road to Hwy 67 \$471,200

Port of Gulfport - US 49 signal timing plans \$200,000

October 2020 Changes MODIFICATION

GRPC/CTA TSP project - \$500,000 Move from 2020 to 2021

Ocean Springs - Steelman Road STUDY - Move from 2020 to 2021 \$48,000

Biloxi - Atkinson Road \$15,000 STUDY Move from 2020 to 2021

Gulfport - Pavement Management STUDY \$80,000 Move from 2020 to 2021

Bay St Louis - ADA Improvements STUDY Move from 2020 to 2021 \$28,000

Jackson County - Hwy 609 STUDY Move from 2020 to 2021 \$112,000

Long Beach - Beatline Road ENV STUDY Move from 2020 to 2021 \$150,000

Ocean Springs - Downtown parking STUDY Move from 2020 to 2021 \$40,000

Long Beach - 5 points intersection STUDY Move from 2020 to 2021 \$96,000

Biloxi - Point Cadet Improvements STUDY Move from 2020 to 2021 \$30,000

Ocean Springs - East Beach Pathway - Move from 2020 to 2021 \$384,000

Gautier - Martin Bluff Road Move from 2020 to 2021 Multiple funding sources Non-urb, TMA, HIP

Bay St Louis - Washington Street Sidewalks - Move from 2020 to 2021 \$120,000

Gulfport - Landon Road \$2,960,000 - Move from 2020 to 2021

October 2020 Changes AMENDMENTS

Waveland - St Joseph Street/Herlihy St and Old Spanish Trail - \$500,000 TAP

Diamondhead - East Aloha Drive PH 2/Veterans to Kalani Drive - \$489,866 TAP

Ocean Springs - Hanshaw Road/Ped Signal @ Cabildo Place - \$82,680

Bay St Louis - Ranch Street/Esplanade Street to Athletic Drive - \$120,000

Bay St Louis - Pine Street/Bay High School - \$140,000 Pascagoula - US 90 Lighting/Pascagoula Street to Industrial Road - \$1,021,913

December 2020 Changes

Jackson County - Highway 609 Gateway and Traffic Study add \$579 STBG to \$112,579 MODIFICATION Gulfport - Landon Road TIP page changes - MODIFICATION

February 2021 Changes

Gautier - Combined the Martin Bluff Road Project with the Martin Bluff Road Pathway Project. Added \$720,000 to the original MB Rd project - MOD

April 2021 Changes

Ocean Springs - Government Street Improvements Hanley Road to Hanshaw Road breakout PHII \$230,000 - Mod

May 2021 Changes

Ocean Springs - Ocean Springs Road change termini from US 90 to Culeoka Dr to US 90 to Rod and Reel St - **Amend**Gulfport - Interconnecting Gulfport BUILD project - add \$7,780,000 in local funds - **Amend**Diamondhead - Add to Study Group - Wayfinding Study \$58,500 - **Mod**

June 2021 Changes

Biloxi - Woolmarket Road Sidewalks - Change terminus from Airport Road to Shriner's Blvd - Amend

July 2021 Changes

City of Moss Point - Add illustrative project - Interstate 10 Commercial Corridor Improvements - \$4,500,000 Mod
Harrison County - Add illustrative project - I-10 Menge Avenue interchange -\$10,000,000 Mod
City of Long Beach - Add illustrative funding to project - Beatline Road Corridor Improvements - \$150,000 Mod
City of Biloxi - Add illustrative funding to project - Popps Ferry Road Improvements - \$2,100,000 Mod

September 2021 Changes

City of Biloxi - Woolmarket Traffic Study Federal\$24,000, Local\$6,000, Total\$30,000 Mod

October 2021 Changes

Jackson County - Roy Cumbest Bridge \$4,700,000 Amend

MDOT - 2022 O&M group is being revised from \$18,200,000 total, to \$22,000,000 total Mod

Ocean Springs - Ocean Springs Road cost increase \$460,000 HIP Amend

Ocean Springs - Government Street cost increase \$285,000 HIP Amend
Biloxi - Pass Road @ Rodenberg Drive added new project \$504,560 HIP Amend
Biloxi - Main Street @ CSX cost increase \$200,000 HIP Amend
Jackson County - Old Fort Bayou cost increase \$750,000 HIP Amend

December 2021 Changes

Ocean Springs - Ocean Springs Road termini change from Rod and Reel Street to Deana Drive Amend

Mississippi Gulf Coast Community College - Campus Pedestrian Connection Plaza - Pedestrian Improvements. MDOT TA \$305,446.00 Mod

Bay St Louis - Pine Street move from 2022 to 2023 Mod

Bay St Louis - Ranch Street move from 2022 to 2023 Mod

Gulfport - Pavement Management study move from 2022 to 2023 Mod

March 2022 Changes

Biloxi - Main Street @ CSX add \$20,000 Mod

May 2022 changes

Add CTA Tram Bridge Project to TIP / FTA5339(b) - \$7,606,960 (80%), FTA5307 - \$4,000,000 (80%), Local - \$7,100,000 Amend Ocean Springs – Add US 90 @ Wachington Avenue & MLK JR Avenue Study (\$120,000 federal) Amend DIberville – Add Lamey Bridge Road Sidewalks Project (\$402,570 Transportation Alternatives) Amend MDOT – Add Hwy 57 Project (\$136,000,000 federal & \$31,600,000 federal) Amend Long Beach – Railroad Corssing Grade Improvements (\$2,500,000 100% federal) Amend

June 2022 changes

Ocean Springs - East Beach Pathway Scope Change from 6.5 sidewalk to 10 ft multiuse pathway Amend

August 2022 Changes

Biloxi - Popps Ferry Road Extension - Add funding \$2,100,000
Bay St Louis - Hwy 603 - Add fuunding \$220,000
Hancock - Texas Flat Road Add project \$184,0567
Diamondhead - Weat Aloha Add project \$800,000
Gulfport - Wasington Avenue Add project \$2,800,000
Gulfport - Airport Road Add project \$400,0000
Ocean Springs - Reily Road Add project \$934,054
Gulfport - Oneal Road @ Three Rivers Road Add project \$440,000

Biloxi - Pass Road @ Iberville Drive Add project \$430,560

Biloxi - Pass Road @ McDonnell Add project \$488,720

Jackson County - Hwy 613 @ Hwy 614 roundabout Add project \$600,000

Long Beach - Beatline Road @ 28th Street Add project \$287,750

Long Beach - Klondyke, RR, Jeff Davis roundabouts Add project \$542,800

Biloxi - MGCCC add project \$480,000

Pass Christian - Henderson Avenue @ North Street add project \$487,264

Jackson - Biddix Evans @ Main Street add project \$1,200,000

Diberville - Lamey Bridge Road add project \$558,400

Gautier - Gautier-Vanceave Road add project \$215,160

Bay St Louis - Seube Street add project \$482,126

Bay St Louis - Felicity Street add project \$546,677

Hancock County - Texas Flat Road (Santa Rosa Pathway) add project \$755,565

Pass Christian - North Street Extension REMOVE PROJECT \$2,591,038

Biloxi - Cedar Lake Road Bridge REMOVE PROJECT \$560,000